APPENDIX U

MINUTES OF PUBLIC MEETINGS

December 2018 Appendices

NEWAI CONSULTING	DRAFT MINUTES EIA Phase Public Meeting – Hartbeespoort	Queries:	Donavan Henning
Clients:	water & sanitation Department Water and Sanataton	Project Name:	Mokolo and Crocodile River (West) Water Augmentation Project (Phase 2A) (MCWAP-2A)
	REPUBLIC OF SOUTH AFRICA A new word for water	Project No.:	10580
Date:	9 October 2018	Time:	16:00 – 18:30
Chairperson:	F. Vogel	Place:	Hartbeespoort NG Church

<u>LW:</u> These minutes are not intended as a verbatim transcript of the meeting, but rather as a summary of the salient discussions which took place.

Attendance

Refer to the completed Attendance Register contained in Appendix A.

NO.		DESCRIPTION	ON	ACTION	TARGET DATE
1.	Opening and V				
1.1	F. Vogel open emphasised the emphasised the the present language of the public Assessmen River (West 2A); and Matters rais Responses	-	-		
2.	Attendance an				
	No apologies were noted at the meeting. F. Vogel introduced the following members of the project team:				
	Organisation	Role	Representatives		
	DWS	Applicant	R. Gillmer		
2.1	ТСТА	Implementing Agent	K. Mabitsela A. Nelwamondo	-	-
	мсс	Technical Team	J. Kroon		
	Nemai Consulting	Environmental Assessment Practitioner	D. Henning C. van der Hoven		
		Specialists	C Chidley (Socio-economic) M Howard (HBP Dam)		



NO.	DESCRIPTION	ACTION	TARGET DATE
3.	Purpose of the Meeting		
3.1	 F. Vogel indicated that the purpose of the meeting included the following To provide an overview of the proposed MCWAP-2A; To present the status of the EIA; To provide an overview of the draft EIA Report for the proposed MCWAP-2A: Water Transfer Infrastructure; To provide an overview of the draft Scoping Report for the proposed MCWAP-2A: Borrow Pits; and To provide a platform for project-related discussions. 	-	-
4	Project Overview		
	stated that the content of the draft EIA Report and prevailing Republic n takes preference over any of the presentations or answers provided durict arise.		
4.1	Context		
4.1.1	 J. Kroon presented the following: Understanding RSA's water scarcity; National rainfall and potential evaporation; Internationally shared basins; Sectoral water usage; Reconciliation strategy studies; Energy and water for energy; National development imperatives; Role and function of existing NWRI to support MCWAP; Proposed MCWAP (New NWRI); Key technical EIA issues; and Institutional arrangements following implementation 	-	-
4.2	Discussion		
4.2.1	F. Botha stated that he was unable to see the duration of the drought periods on the slide which showed the levels of the Hartbeespoort Dam, specifically troughs where it indicated the periods prior to the last 10 years where the level went down to 60%. He also added that he didn't see a projection of what the levels of the dam will be in the future. F. Vogel stated that the three distinct drought periods showed in the presentation were during the years 1971, 1984 and 1992. He also added that the stochastic projections of what the dam levels may be in the future will be provided in the slides to follow.	-	-
5	EIA – Water Transfer Infrastructure		
5.1	Overview of the Draft EIA Report		
5.1.1	 D. Henning presented the following: MCWAP-2A components – Water Transfer Scheme Infrastructure; Outline of the EIA process; Content of the EIA Report; Environmental Legal Framework; Project Description; Alternatives; Profile of the receiving environment; 	-	-



NO.	DESCRIPTION	ACTION	TARGET DATE
	 Specialist studies; Impact assessment and mitigation measures; Public participation; and Conclusions and recommendations. 		
5.2	Specialist Studies		
5.2.1	 M. Howard presented a summary of the Hartbeespoort Dam Specialist Opinion; and C. Chidley presented a summary of the Socio-Economic Impact Assessment. 	-	-
6.	Discussion		
6.1	F. Botha stated that M. Howard referred to 'Algae', and asked whether that includes Cyanobacteria (blue-green algae). M. Howard stated that it is correct and that all primary producers were included. F. Botha added that it is very significant that it drops to 15 m where the algae can still survive. M. Howard stated that what outcompetes the microcystis to everything else is the fact that it has gas vacuoles in it which allows it to come to the top, and therefore it outcompetes the blue-green algae. He added that that's where the problem lies is at the moment you can get rid of the shift from the cyanobacteria out, then the green algae can float up and down, and that is the biggest problem with the dam is that it is currently dominated by cyanobacteria.	-	-
6.2	G. Law indicated the study considered the impact of a 2 m drop, and he asked what the impact of a 6 m drop is. M. Howard stated that the dam is not stratified in winter and therefore if it had to drop to 6 m with the implementation of MCWAP, there would be no change. There is no thermocline in winter, but in spring when the thermocline starts developing, it will be similar to what happened from 2004 to 2009. This means that there will be no change to the stratification pattern with the implementation of MCWAP.	-	-
6.3	P. Venter asked what the effect would be on the thermocline if there is more hyacinth on the dam. He noted that presently there is 150-200 hectares in the past two years. M. Howard stated that his study didn't look at that aspect, but research has been done and shows that it can act as a cover and the roots of the hyacinth absorbs oxygen, it therefore becomes oxygen limited underneath the hyacinth cover and lower oxygen level at the top and lower solar penetration. He indicated that you then get a period where it is mixed for longer and the thermocline is broken down for a longer period of time due to this matt of hyacinth, which typically occurs towards the end of summer. However, in the winter the hyacinth starts to die off and it is then in senescence and doesn't grow. P. Venter added that it is normally the case, however, for the Hartbeespoort Dam it is different and since they have stopped harvesting, the hyacinth has actually increased during the winter months. He indicated that the hyacinth creates its own micro-climate. He further noted that the hyacinth in the Hartbeespoort Dam stays for extended periods.	-	-
6.4	F. Botha stated that there is a good example of the impact of hyacinth and he referred to a slide in the presentation. He pointed out that there is no spike even during the summer period and that is because the chlorophyll-a level is low due to the phytoremediation of hyacinth, which have cleared the dam with a secchi disk depth showing 2 m and more.	-	-
6.5	M. Burger stated that he also has an earth dam and it is good for the dam level to drop and lower in volume, and in the shallow areas they dry and then die. He added that for Hartbeespoort Dam they can use the dry	-	-



NO.	DESCRIPTION	ACTION	TARGET DATE
	periods to clean out the dam's sediment. The dam's capacity can increase if you remove the sediment currently in the bottom of the dam.		
6.6	F. Botha stated that he would like to add to the comment made about the 'muddy planes'. He noted that the drop in level will create about 800 hectares of muddy planes and in spring it becomes the area of cultivation of hyacinth seeds that germinate in the mud. What happens is there are millions of small hyacinth plants in the mud and when the dam then starts to increase in water level, all the hyacinth enters the dam and the hyacinth then starts to grow at a tremendous rate. Even when the hyacinth is brown, they remove a lot of nutrients and multiply vegetatively and form daughter plants and don't need photosynthesis to grow.	-	-
6.7	G. Law stated that if the dam level even drops 5 m by his estate, it creates a security problem because a footpath is created right around about 80% of the dam, which impacts on 90% of the estates. He indicated that this is a security impact that hasn't been taken seriously enough in the study, which only focuses on the state land. He also added that the other flaw of the project is that a drought season has not been taken into consideration, and between 1997 and 2007 there have been no drought so does that mean that it goes down from 67% to 10% in a drought season? He asked what happens when no rain comes in one year, which hasn't been presented. He asked if the dam is going to get to a point where you can't even pump water out of the dam and then the local community won't even be able to get water. He indicated that with regards to the socio-economic impact, it was stated that the value of property goes up when there's water and goes down when there isn't water, and the landowner benefits from that. However, the municipality actually benefits from it because he pays rates and taxes on the value of his land, so if the properties around the dam are devalued then you will ultimately devalue an already bankrupt municipality, which will have a huge impact on the employment. He also stated that he disagrees that tourism is only 0,9%, as it is impossible and there has been no consideration of how many cars actually drive to the area around the dam every weekend. Development and tourism has grown in the last 7 years. Another impact will be on the restaurants around the dam, or activities associated with the dam like people who come to look at the dam and not necessarily use it. If there is a mud pit, it will affect the restaurants as no one will go there because of the smell. The other biggest employment line is the low income employees who work at these restaurants and hotels and BnB's around the dam. Estates around the dam are reliant on water supply from boreholes, and when the water drops the water table drops as	-	



NO.	DESCRIPTION	ACTION	TARGET DATE
6.8	G. Law asked if the project gets going and the water is supplied to the end users, what happens if there is a drought. He asked if the end user will get less water or will the farmers and residents of Hartbeespoort Dam come second because the water is needed for Medupi. F. Vogel stated that there is a national policy for all the catchments in South Africa, which allocates priority in terms of who can be restricted (i.e. categories). The restrictions are that gardening and farming are cut back first, and then other users and some industries. When restrictions are in place, it means that everyone will be restricted but with different levels. He also added that in J. Kroon's presentation reference was made to an 'operating forum' that gets involved with annual decision making. During periods of droughts there is a mechanism to inform users.	-	-
6.9	Judy stated that she was shocked that the team was more representing Medupi and Matimba than the social and environmental issues. She asked if anyone had read the latest IPCC report and if you had you wouldn't be promoting this project. Gauteng is rapidly growing at half a million people that all have to be fed and we are running out of water and pursuing a fossil fuel economy. She added that she lives by the dam and has a grandchild and not sure how we will be able to afford food for him without water. She stated that they cannot afford this water to go to Medupi, and in this time and day we must let the past mistakes stay in the past and not perpetuate the cost we are all going to pay for the past mistakes. We must stop the madness now and we need to use water where it is most needed, for people and for agriculture. She indicated that the report does not include the option to go for renewable energy instead and just cutting our losses, which is the prime fatal flaw in this entire exercise. In the technical study we didn't see who we are giving up the livelihoods of our people for, who is benefiting from this. Is it Medupi? We have all read the newspapers and we know who are behind Medupi and all the coal industries, and we know what happening with the social situation. We are further feeding these industries with our resources. There is no alternative to water, however there are plenty alternatives to energy, and nowhere in the report is it saying this. No climate scenarios and no preparation for droughts were made, which is coming our way. The last point is the on the Hartbeespoort economy. If you look at Hartbeespoort Dam, it's called "Harties" because the heart of the economy is that dam. If you mess with that your 1,7 growth rate will be finished because we are all going to go. You are feeding a fossil fuel economy that is unsustainable and completely off the track with climate change, and you are saying that 'we are growing the economy.' You are taking away an economy that is actually working and where t		



NO.	DESCRIPTION	ACTION	TARGET DATE
	not just for Medupi, but for the whole of Lephalale, as it is a very dry area. J. Kroon also mentioned that the current draft IRP is in the 60-day public review period, and the way to influence that decision is not through this project, but rather through the IRP review period. D. Henning also added that the water that is targeted to transfer emanates from the Vaal catchment, and is the return water from the wastewater treatment works. The drive for the project is the Flu-Gas Desulphurization (FGD) technology, which is to enhance the emissions in terms of sulphur content.		
6.10	P. Hollick stated that he stays in Westlake Estate and has concerns with regards to the water table and level around the dam, and has yet to hear what the effect will be of the water level on the boreholes. He stated that most of the estates all run off boreholes and if the levels are going to go down due to this project that this will impact on the residents. F. Botha added that he has done a study together with TUT students on the water quality of the borehole water in the area (Schoemansville, Ifafi, and Meerhof) and could not find a link between the dam and the borehole water. This is because the boreholes are fed by an aquifer, which is not linked to the dam. However, he can't say how it is on the western side, a test can be done to see if the borehole water contains phosphates, which is a clear indicator if the borehole is linked to the dam. They also have a specialist by the dam in Meerhof, who has done his PHD on the underground water system in the area. D. Henning will engage with the mentioned specialist further.	D. Henning	TBC
6.11	G. Havenann stated that with regards to risk mitigation, which might or might not have been included in the documentation, the question that the whole economic development of an area depends on the resource it surrounds. Here it is a state-owned resource, which is water. If you have an economy that has been developed around it and you start killing the economy by withdrawing the water, then surely they can take the issue to the constitutional court. There will be economic impacts because the economy is built around the water resource and not anything else and that is where the development comes from. If you kill that area you kill the development. He added that you need to take into consideration that you will find all the landowners around the dam will start going to the constitutional court because the businesses and economy is being killed. C. Chidley stated that the economic data can be relied on and it is based on 2017 data. If you look at tourism data in the Madibeng Municipality, it shows approximately R500 million value for accommodation and catering in 2017. The point that tourism is obscured is correct, because there is a certain amount of retail made that occurs from day tourism. The impact is robust and won't be killed, it will possibly reduce. The economy is mixed and isn't just focussed on the dam, but also on Tshwane and Johannesburg, and on mining and manufacturing and a lot of people that stay here don't all have waterfront properties. It's not only focussed on the perimeter of the dam.	-	-
6.12	P. Venter stated that there was a previous socio-economic study done which looked specifically on the property prices of the Hartbeespoort Dam in totality, and the turnover of property prices which is an economy in itself. If you consider the impact of the dam on property prices, such as the impacts caused by the hyacinth on the dam, people don't even come to play golf on the golf courses. The broader economy should be looked at because it drops when the prices of the local investments drop. Many developments are ready to start, however, it is the national economy that keeps them down, but many agents want to know when the hyacinth will be cleared. The growing economy around	-	-



NO.	DESCRIPTION	ACTION	TARGET DATE
	Hartbeespoort is property related and a broader look is needed. We need to be sensitive to the investors around the dam.		
7.	Closure		
7.1	F. Vogel thanked everyone for their participation and also stated that written comments will also be appreciated. The meeting adjourned at 18:30.	-	-

Appendices
Appendix A – Attendance Register
Appendix B – Presentation



APPENDIX A

ATTENDANCE REGISTER



NEMAI CONSULTING	ATTENDANCE REGISTER – EIA Phase Public Meeting: Hartbeespoort	Queries:	Donavan Henning ■ 011 781 1730 □ 011 78-1 1731 ☑ donavanh@nemai.co.za	
Clients:	water & sanitation	Project Name:	Mokolo and Crocodile River (West) Water Augmentation Project (Phase 2A) (MCWAP-2A)	
	White and Santation REPUBLIC OF SOUTH AFRICA A new world for water	Project No.:	10580	
Date:	09 October 2018	Time:	12:00 - 18:30	
Chairperson:	F. Vogel	Place:	Hartbeespoort NG Church	

Representative Name and Surname	Name of Organisation	Designation	Contact Details	Sign	Apologies
Fanie Voge!		Meeting Chairman			
Ronald Gillmer	DWS	Chief Engineer: Options Analysis		Bin	+
Hannes Pretorius	DWS	Area Manager: Harlbeespoort		7	
Petrus Venter	DWS	Deputy Regional Director: North West	012 253 1026 082 807 6098 VenterP@dws.gov.za	XX	
Rens Botha	Limpope-North West Preto CMA The V Aps	Chief Engineer: Water Resources Management	© 012 392 1308 ★ 082 808 9560 ■ BothaR@dws.gov.za	RB	
Azwianewi Nelwamondo	TCTA	Environmental Manager	© 012 683 1200 € 082 809 5101 ANelwamondo@tcta.co.za		Apolan
Kgopotso Mabitsela	ТСТА	Project Manager	13 012 683 1200 15 ⊠ kmabitsela@tcta.co.za		APOLIG
Thembani Mashian e	тста	Project Coordinator			

Representative Name and Surname	Name of Organisation	Designation	Contact Details	Sign	Apologies
Andries Thebe	ТСТА	Land Acquisition Manager	1 012 683 1200		
Segomotso Kelefetswe	ТСТА			She)	>
Thato Shale	ТСТА	Social Specialist	1 012 683 1229 1 ⊠tshale@tcta.co.za	822	
Minenthle Luthuli	TCTA		☎ 012 683 1226 ★ ■ mluthuli@tcta.co.za		
Jaap Kroon	TCTA/Aurecon	MCC	2	Hace	
Johan Pienaar	мсс	Project Manager	1 012 643 0670 1 082 808 7166 ■ johanpie@mcwap.co.za		
Pieter van Rooyen	WRP Consulting Engineers	Water Resources Specialist	2 012 346-3496 1 082 321 3446 ☑ Pieterv@wrp.co.za	, /	
Christian Van Der Hoven	Nemai Consulting	EIA Assistant	© 011 781 1730	Tull	
Donavan Henning	Nemai Consulting	EIA Project Leader	3 011 781 1730 1 082 891 0604 ⋈ donavanh@nemai.co.za	Day	
Whe Harrow	u /	HBO lindy	0726992734	MUL	
		10	3		

Representative Name and Surname	Name of Organisation	Designation	Contact Details	Sign	Apologies
Machiel Burger	M. J. Burger (PTY) LTO	burgerm@absa=	\$ 0848032703	in Burger.	
HJL 14:11s	Boer.	hills Ochsamil	422325289	The same	
Takeshi Kozu	JICA	Kozu, takeshi@jica.		神健	
Wick Formie	HBP Box Fan	nict Ohboib.co. to	a 082332323	NZ	
JOCO MACAN	Uniwood Leat SA	MP	1 0859518652	AL.	
Par Hours			0829253862 PAUL HOLLICK 167@GHAIL.CO	- Rudlid	
ANNEHE BOHLA	Paivaat		0829247887	Botha	
Fulli Sothe	HRSC/Heady	fj bother icon	0836407717	Holly	
DUNCAN HOLMS	BEACH CLU GS	6 m	* 082 0708032.	gall.	
GREGLAW	CARIBBONN BU	CH HOM	6794442893	lucyous	
Pkun Lavena	nn Poale	dieanview a telkonsone	© 0829095489	1	

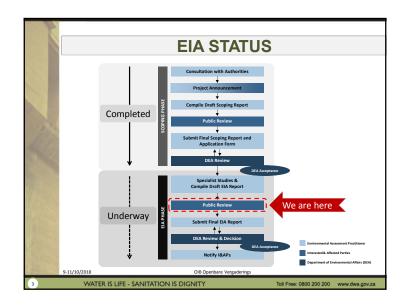
APPENDIX B

PRESENTATIONS

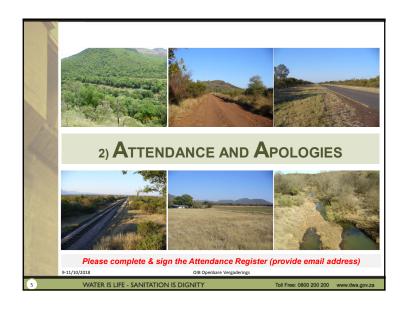


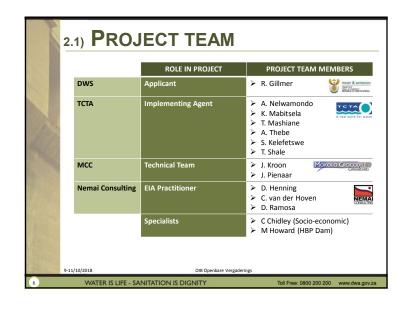




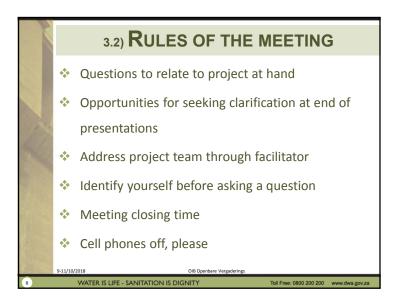




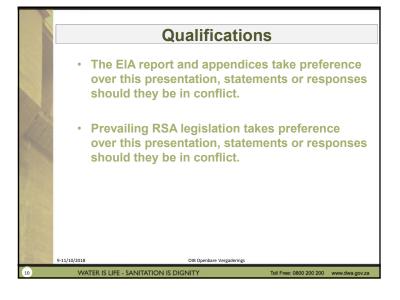





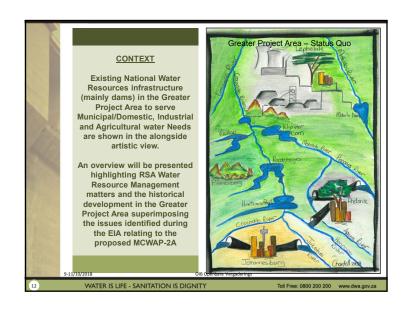




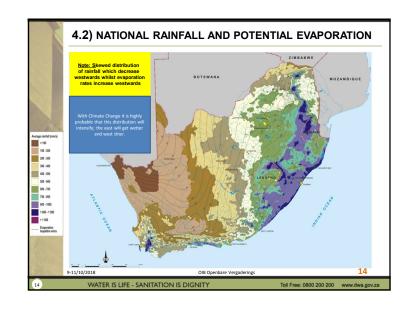


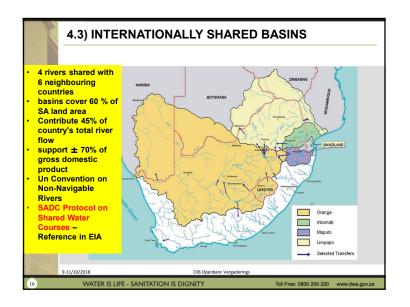


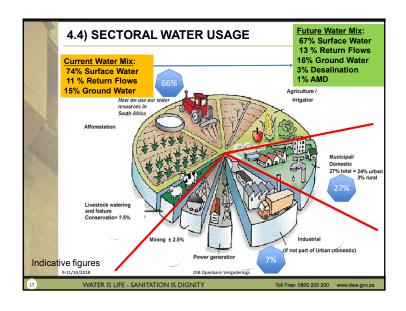


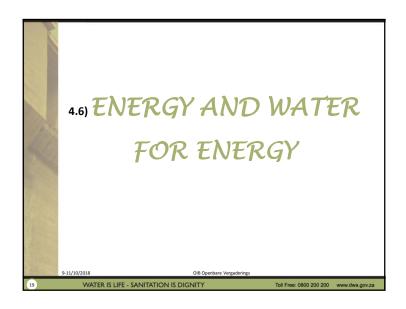




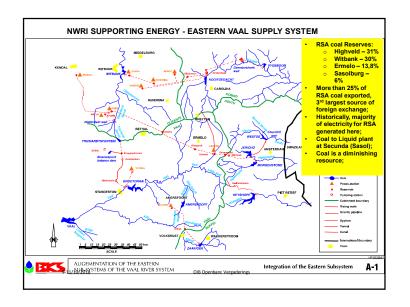





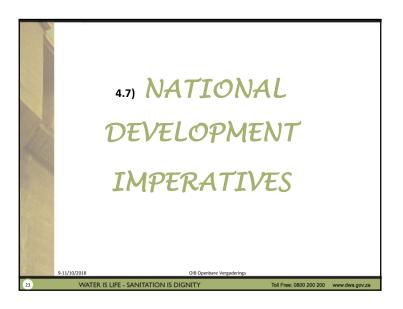





4.5) RECONCILIATION STRATEGY STUDIES • Develop future water requirement scenarios in consultation with users (2008, 2012 and 2015) — During the previous Public Meetings Mr. van Rooyen presented the 2015 Recon demonstrating the availability of water for the proposed MCWAP-2A. Presentations are included in EIA. Refer to DWS website for 2015 Recon. • Investigate all possible water resources and other interventions • Investigate all possible methods for reconciling the requirements with the available resources • Make recommendations for development and implementation of interventions 9-11/10/2018 OBECTION STRATEGY STUDIES • Develop Studies of the proposed MCWAP-2A. Presentations of the proposed MCWAP-2A. Presentations are included in EIA. Refer to DWS website for 2015 Recon.




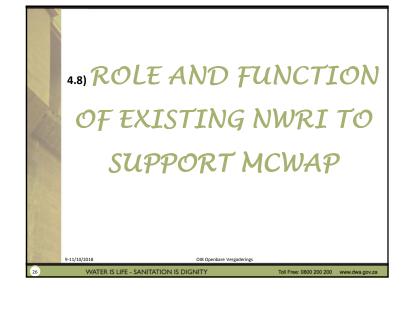





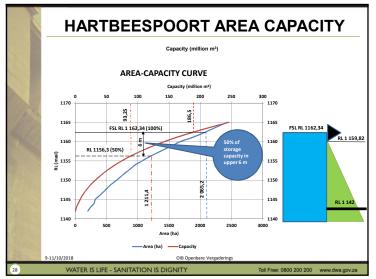
The Integrated Resource Plan in the RSA context is not the Energy Plan - it is a National Electricity Plan. It is a subset of the Integrated Energy Plan. The IRP is also not a short or mediumterm operational plan but a plan that directs the expansion of the electricity supply over the given period; DWS follows the latest approved IRP issued in 2010; New draft IRP issued on 27 Aug 2018, 60 days for comments. It includes inter alia renewables, coal and nuclear as part of the electricity mix over the given period. 6 Sept 2018 Eskom received Authorisation for FGD for Medupi. OIB Openbare Vergaderings WATER IS LIFE - SANITATION IS DIGNITY Toll Free: 0800 200 200 Weww.dwa.gov.za

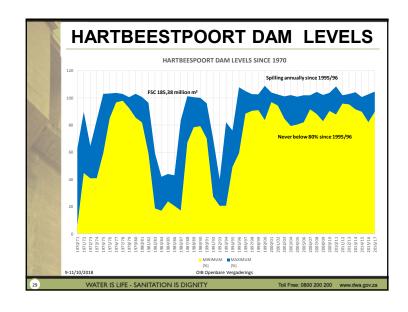


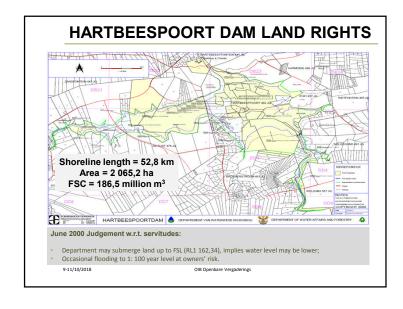


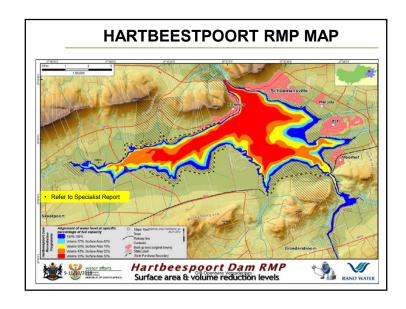
















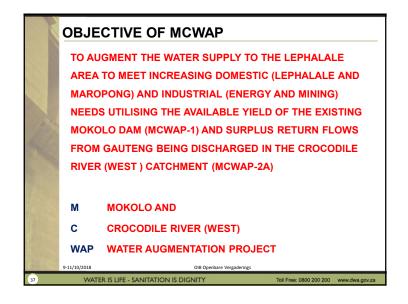




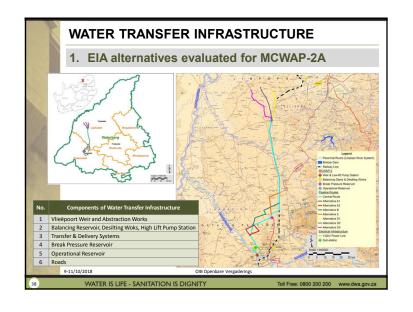


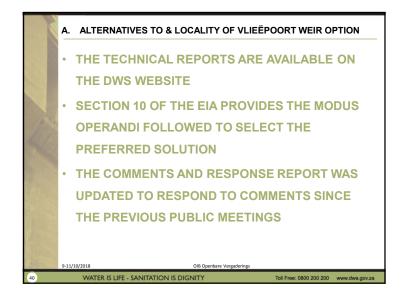


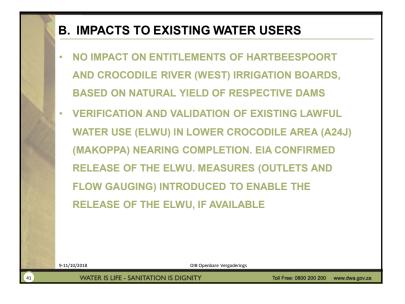


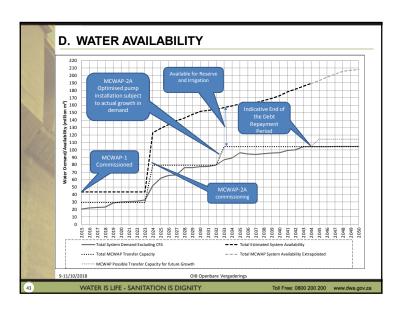























"SYSTEM OPERATING FORUM"

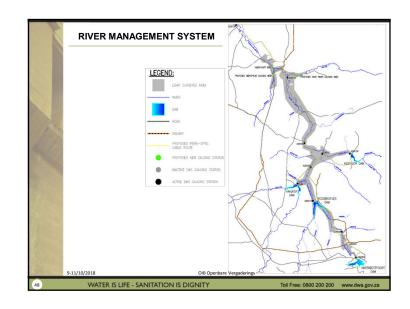
"A MCWAP system operating forum will be established by DWS before Operational Declaration, comprising relevant senior stakeholders from various water use sectors (municipal, agriculture and industrial) within the MCWAP water supply system, including TCTA, to provide a consultative platform for implementation, monitoring, auditing, reviewing and updating of system operating rules and/or restrictions"


911/10/2018


OB Openbare Vergaderings

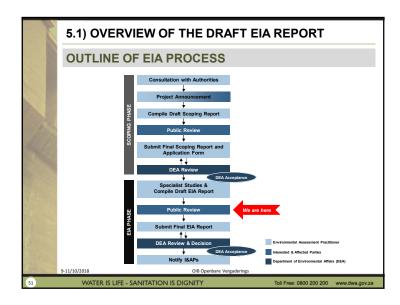
WATER IS LIFE - SANITATION IS DIGNITY

Toll Free: 0800 200 200 www.dwa.gov.za

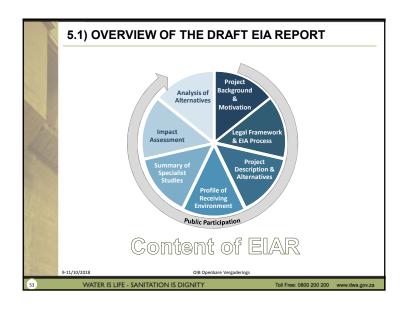

















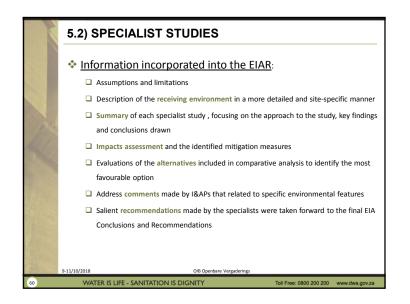

















Mokolo Crocodile Water Augmentation Project

Specialist Opinion
Potential Impacts on Hartbeespoort Dam
Public Meeting
9 October 2018

9-11/10/2018

OIB Openbare Vergaderings

Content



- Terms of Reference
- Data Sources
- Operational Plan
- Impacts on Stratification
- Impacts on Primary Production
- Impacts on Water Quality
- Impacts on Macrophytes
- Mitigation Measures

9-11/10/2018

OIB Openbare Vergaderings

Terms of Reference



Identify the impact of the implementation of the MCWAP project on the limnology of Hartbeespoort Dam and specifically potential consequences of the impoundment having variable water levels during certain parts of the year.

The median volume estimates for the Dam's future operational scenarios were used

9-11/10/2018

Data Sources



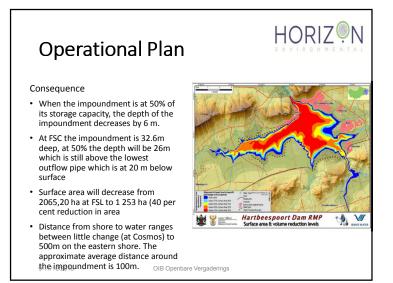
- 1997 to 2018 Water Quality Data;
- 1997 to 2018 National Eutrophication Monitoring Programme;
- 1997 to 2018 Hydrological Monitoring Data;
- "Stelselontleding en gebruiksreëls" Presentation to Hartebeespoort Dam stakeholders 13 March 2018; and
- Hartbeespoort Public Meeting 13 March 2018.

9-11/10/2018

018 OIB Openbare Vergaderings

HORIZ[®]N **Operational Plan Current State** Maintained at Full **Supply Capacity** Releases are made to supply irrigation, industrial and domestic to Magalies Water, and Comparison between Total inflow and inflow from Crocodile River a small component of local domestic use. Inflow dominated by Crocodile River 9-11/10/2018 OIB Openbare Vergaderings

Operational Plan DAM STORAGE HARTBEESPOORT DAM DAM STORAGE H



Operational Plan



Impacts

- Smaller volume in the impoundment may increase the impact of the nutrient load to the impoundment as there is a smaller buffering capacity;
- The lowered depth will impact on shoreline areas as more land is exposed, external influences from wind and sun increase and the stratification patterns within the impoundment may change; and
- The reduction in surface area will provide less area for macrophyte infestation and thus the nature of compaction and removal may also change

9-11/10/2018

OIB Openbare Vergaderings

Impacts on Stratification Temp Difference between surafce and 15m Current State · Hartbeespoort Dam shows a strong thermocline at 15 m below surface • 5 degrees C difference in summer • 0,5 degrees C in winter Dissolved oxygen at surface and 15 m · Thermocline forms the barrier for oxygen replenishment Anoxic conditions during summer (<1mg/l) Oxygenated in winter (>4 mg/l 9-11/10/2018 OIB Openbare Vergaderings _____O-Diss-Water (OXYGEN DISSOLVED) (mg/L) Depth 1!

Water Temperature Profile of the Lake Stratification = Layers Thermal Profile Warmwater "Epilimnion" Rapid temperature change "Thermocline" Coldwater "Hypolimnion" Coldwater Hypolimnion

Impacts on Stratification



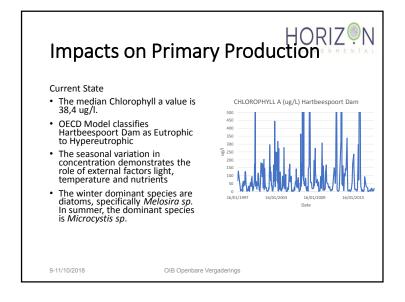
Consequences

- Thermocline depth is an important and integrative factor for plankton community structure
- Should the fluctuation in depth last over more than the winter period into the time when stratification occurs, and the impoundment changes its stratification pattern, then this could provide more water habitat for phytoplankton and thus increase the biomass.

9-11/10/2018

OIB Openbare Vergaderings

Impacts on Stratification Impact · Variable water volumes during the period 2004 to 2009 Effect of reduced volume on temperature and oxygen at 15m · Net decrease in depth during the low volume levels was 2 m. Still a strong hypolimnion with anoxic conditions Predicted water volumes and thus depth for spring and early summer during the implementation of MCWAP indicate that the depth of the impoundment will be 2 m below FSC at this time. · Impoundment is not stratified during winter, there will be no change to current status of the stratification of the impoundment as a result of MCWAP. 9-11/10/2018 OIB Openbare Vergaderings



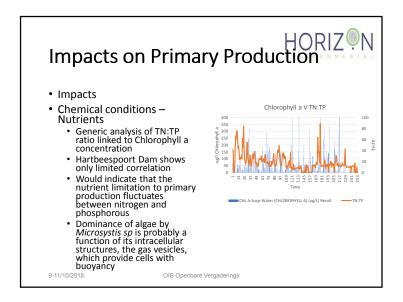
Impacts on Primary Production

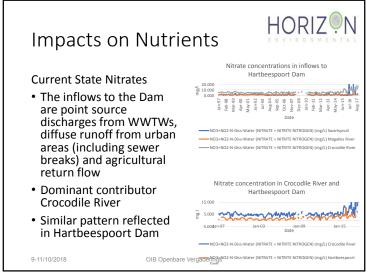
Impacts

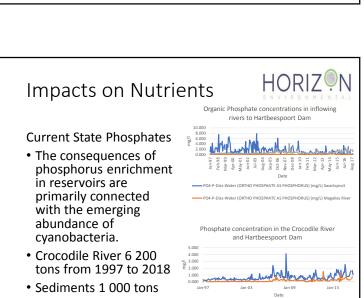
- Physical conditions Temperature
 - Unlikely increase temperature in winter when algal production in the impoundment is already low
 - Summer periods (at 50th percentile), it is estimated that there will be no major change to the thermocline, thus no change in trophic status and algal blooms

9-11/10/2018

OIB Openbare Vergaderings







9-11/10/2018

HORIZ[®]N

Impacts on Nutrients

Impact on Nitrates

- Unlikely to have a significant effect in winter, as primary production is limited by temperature and light during this period.
- During summer periods under the 50th percentile scenario, high concentrations of nitrates are suitable for blooms of algae. With the advent of MCWAP, these high concentrations are expected to continue and thus blooms of algae will continue to occur.

9-11/10/2018

OIB Openbare Vergaderings

Impacts on Nutrients




Impact on Phosphates

- Winter load to the impoundment remains constant as the dominant flow is the Crocodile River.
- However, the lowered water level in the dam will expose a certain portion of the sediments and through desiccation and physical action by wind, phosphates can be released when the impoundment starts to fill.
- Possibility that the primary production in the impoundment will increase during the early spring and summer period when temperature and solar radiation becomes favourable for algal growth

9-11/10/2018

OIB Openbare Vergaderings



Impacts on Macrophytes



Impact

- Water hyacinth die back in the winter periods.
- It's minimum temperature tolerance is 12 degrees C.
- The impact of the MCWAP in winter is unlikely to affect the current status of hyacinth in the impoundment.
- As the temperature rises in spring, the hyacinth begin to recover and once temperatures reach the mid 20's, hyacinth is at its most productive. Hyacinth are prolific growers and can double in mat size within 2 weeks.
- Reduction in area in spring is relatively small and thus there is unlikely to be any significant change to the prolific growth of hyacinth on Hartbeespoort Dam

9-11/10/2018

OIB Openbare Vergaderings

Mitigation measures




While there are no specific measures identified as a result of MCWAP implementation, general catchment mitigation measures could include measures such as:

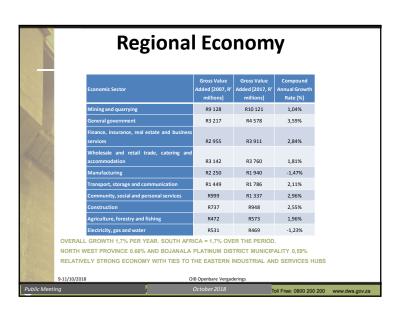
- Reduction at source reduce nutrient loading by maintaining upgrading point source water treatment works and diffuse source breakdown of water reticulation systems;
- Pre-impoundment treatment installation of a pre-lake or wetland to assist with the removal of nutrients before they enter the impoundment; and
- In-lake treatment building from the now defunct Hartbeespoort Dam Management Plan for a longer period of time and a on a continuous basis.
- These actions will also assist with supplying a better quality water to MCWAP in the future.

9-11/10/2018


OIB Openbare Vergaderings




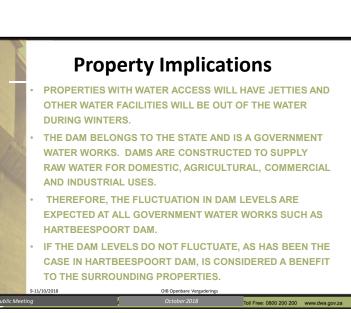









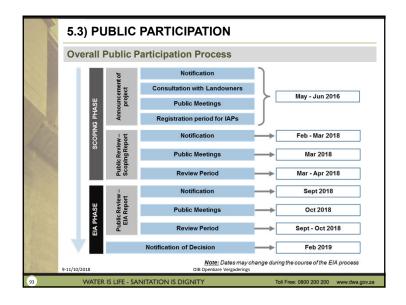







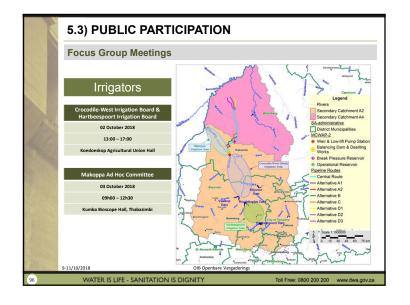


MKWAP-2 OIB 9/10/2018











Openbare Vergaderings 24

MKWAP-2 OIB 9/10/2018









Openbare Vergaderings 25

MKWAP-2 OIB 9/10/2018



Openbare Vergaderings 26

NEMAI CONSULTING	DRAFT MINUTES EIA Phase Public Meeting - Thabazimbi	Queries:	Donavan Henning 2 011 781 1730 3 011 781 1731 3 donavanh@nemai.co.za
Clients:	Water & sanitation Departments Department Sanitation REPUBLIC OF SOUTH AFRICA A new word for water	Project Name: Project No.:	Mokolo and Crocodile River (West) Water Augmentation Project (Phase 2A) (MCWAP-2A) 10580
Date:	10 October 2018	Time:	13:00 – 17:00
Chairperson:	F. Vogel	Place:	Kumba Bioscope Hall, Thabazimbi

<u>LW:</u> These minutes are not intended as a verbatim transcript of the meeting, but rather as a summary of the salient discussions which took place.

Attendance

Refer to the completed Attendance Register contained in Appendix A.

NO.		DESCRIPTION	ON	ACTION	TARGET DATE
1.	Opening and V	Velcome			
1.1	F. Vogel opener present. He em The public the present language of the public Assessmer River (Wes 2A); and Matters rais Responses	-	-		
2.	Attendance an	d Apologies			
	F. Vogel introdu Organisation				
	DWS	Role Applicant	Representatives R. Gillmer		
2.1	тста	Implementing Agent	K. Mabitsela A. Nelwamondo T. Shale M. Luthuli	-	-
	MCC	Technical Team	J. Kroon		
	Nemai Consulting	Environmental Assessment Practitioner	D. Henning C. van der Hoven		
		Specialists	A Gouws (Agriculture) A Phamphe (Ecology) B Orban (Wildlife) C Chidley (Socio-economic)		



NO.	DESCRIPTION	ACTION	TARGET DATE
NO.	DESCRIPTION	ACTION	TARGET DATE
3.	Purpose of the Meeting		
3.1	 F. Vogel indicated that the purpose of the meeting included the following To provide an overview of the proposed MCWAP-2A; To present the status of the EIA; To provide an overview of the draft EIA Report for the proposed MCWAP-2A: Water Transfer Infrastructure; To provide an overview of the draft Scoping Report for the proposed MCWAP-2A: Borrow Pits; To provide a platform for project-related discussions. 	-	-
4	Project Overview		
Africa (R	stated that the content of the draft EIA Report and appendices and preva SA) legislation takes preference over any of the presentations or answe should any conflict arise.		
4.1	Context		
4.1.1	 J. Kroon presented the following: Understanding RSA's water scarcity; National rainfall and potential evaporation; Internationally shared basins; Sectoral water usage; Reconciliation strategy studies; Energy and water for energy; National development imperatives; Role and function of existing NWRI to support MCWAP; Proposed MCWAP (New NWRI); Key technical EIA issues; and Institutional arrangements following implementation 	-	-
5	EIA – Water Transfer Infrastructure		
5.1	Overview of the Draft EIA Report	-	-
5.1.1	 D. Henning presented the following: MCWAP-2A components – Water Transfer Scheme Infrastructure; Outline of the EIA process; Content of the EIA Report; Environmental Legal Framework; Project Description; Alternatives; Profile of the receiving environment; Specialist studies; Impact assessment and mitigation measures; Public participation; and Conclusions and recommendations. 		
5.2	Specialist Studies	-	-
5.2.1	 A. Phamphe presented a summary of the Terrestrial Ecological Impact Assessment; B. Orban presented a summary of the Wildlife Impact Assessment; 		



NO.	DESCRIPTION	ACTION	TARGET DATE
	 A. Gouws presented a summary of the Agricultural Impact Assessment and Wetland Impact Assessment; and C. Chidley presented a summary of the Socio-Economic Impact Assessment. 		
6	EIA – Borrow Pits		
6.1	Overview of the Draft Scoping Report	-	-
6.1.1	D. Henning presented the following:Content of the scoping report; andProgramme;		
7.	Discussion		
7.1	G. Bauer stated that as previously mentioned during the meetings in the Scoping Phase, there is approximately 200 hectares of natural habitat on the remainder portion and portion 10 of the farm Mooivallei 342. Currently the free-ranging game is situated North-East of the pipeline route and the animals' use the Crocodile River as a water source, which will be hindered during the construction period, therefore either temporary access to the river or water provision will be required and have to be maintained for that section of the pipeline during construction. D. Henning stated that in this section the pipeline fragments the property and therefore blocks off the corridor which the animals use to access water. The principal is that access will have to be maintained and will have to be taken into account when planning the construction, and it can also even be included as a condition of the environmental authorisation, and will be incorporated in the conditions of the EMPr to be implemented during construction.	-	-
7.2	B. Enslin stated that the wildlife specialist made the recommendation that a 12 month prior notification be given to the landowners who will have to shift their breeding camps on the farms. His recommendation is that more than 12 months be given due to the difficulty of shifting camps on farms. D. Henning stated that best practice is to provide landowners a minimum of 12 months, which TCTA would have to consider. A. Nelwamondo stated that 12 months notification can be given to the landowners during TCTAs commencement of land acquisition and procurement of the contractor.	-	-
7.3	B. Enslin asked whether adjacent properties that have camps against the fence that will be directly affected by the construction servitude, will also be notified and compensated by TCTA in order to shift the camps before construction commences. A. Thebe stated that it will have to be considered and assessed by TCTA during the construction period, as and when it is acquired.	-	
7.4	C. Vos stated that if the pipeline is constructed on the servitude road next to his farm, it doesn't matter which side the pipeline is constructed, the wildlife on his farm will still be affected by the construction servitude, and will TCTA be able to ensure that there will be no problems. A. Thebe stated that if there is sufficient evidence, a claim may be submitted. A. Nelwamondo stated that the notification will be to all direct and adjacent affected landowners. C. Vos added that what is said and what actually happens on the ground, is not the same and he has experienced this before.	-	-
7.5	A. Botha stated that it was mentioned in the presentation that the dust on site during construction period will be managed by either the use of water, or chemical suppression. She asked what kind of chemicals will be used during construction. D. Henning explained that they won't use	-	-



NO.	DESCRIPTION	ACTION	TARGET DATE
	any chemicals that may cause pollution. The norm is to use a water tanker that sprays the roads to manage dust, however the access to water is going to be minimal along the route, therefore alternative methods might be required, such as the use of polymers which bind to the dust particles. There will also be on-site monitoring for air quality, where dust buckets will be used to measure against the standards which are prescribed in legislation and the Environmental Management Programme (EMPr).		
7.6	M. Schrenk stated that he requires the locality maps of the gauging weirs upstream of the Vlieëpoort weir (i.e. Paul Hugo, Sand River and Bierspruit weir). He also requested an electronic copy of the reports as the hardcopy is too big to read in the public library. D. Henning stated that the locality maps and a link to the website in order to access the electronic version of the draft reports, will be provided.	Nemai	TBC
7.7	H. Pieters stated that he comes from Marikana and has previously had many issues with similar projects in the area, but the biggest issue was who do you consult with in order to get assistance. He requested that the list of those contact details of the necessary parties be provided. He heard that there will be blasting during the construction period, and asked at what frequency will the vibrations pass through the ground and what effect will that have on wildlife, if their game breaks fences due to the blasting, how will that be managed. He also added that due to the vibrations, many issues arise in areas that have dolomites present due to the seismic activity caused by blasting. D. Henning explained that Nemai Consulting is the contact person for the EIA phase, then if environmental authorisation is granted and the appeal process has ended, then the contact person will become TCTA, as they are the implementing agent for the project. Then during the construction period, there will be two main contacts, the first will be the Community Liaisons Officer (CLO) who will be on site and can be contacted by the public. The CLO will then record the incident and it will be categorised based on the severity of the impacts and a target date will be set in order to resolve the issue. Then there is also an independent Environmental Control Officer (ECO) who will report on incidents that do not follow conditions prescribed in the EMPr and EA. The ECO then reports the issue to the implementing team, and if they do not resolve the issue then the ECO can present it to DEA and the Green Scorpions. During operation phase, the contact will become the Department of Water and Sanitation. J. Kroon recommended that a section be provided in the EIA Report that explains exactly who the authority belongs too at each phase of the project, as well as a contact person. A. Nelwamondo added that after the EA is granted, notification will be provided to the IAPs which will include all the necessary contact details. F. Vogel added that with reg	-	-
7.8	H. Pieters stated that the pipeline is approximately 3 m in diameter, what pressure will be in the pipe because the concern is that what happens when the pipe bursts.	-	-



NO.	DESCRIPTION	ACTION	TARGET DATE
7.9	H. Richardson stated that she lives by the Sand River, by the gauging weir. Her concern is that she uses the access road at the back of her plot, which crosses the Sand River, to get the other side of her property with her cattle, and asked how she will be able to access the other side of her property during the construction period. D. Henning stated that provisions have been made in the EMPr, to ensure that landowners will have access to their property at all times. Animals will also need access to get to water sources, so during the time when TCTA start negotiating for the servitude as part of the land acquisition process, conditions will be set for the servitude and will also include the specific conditions for every property.	-	-
7.10	G. Bauer stated that with regards to the concern about the impact of the construction servitude on the adjacent property, he suggested that farms with breeding camps situated 150 m from the construction servitude, should also be given the 12 month notice, in order to plan and make arrangements.	-	-
7.11	R. Holtzhausen stated that the EIA was easy to download, however he had difficulties with the large appendices, which will need to be split. He stated that it was mentioned in the EIA, that there will be two pipes, and then a possible third pipeline in the future, is it a mistake or will that actually happen. He also asked whether the road the pipeline follows, which is used for access by the surrounding farms, will become part of the 40 m construction servitude, or will an additional road be built next to the existing one. J. Kroon explained that with regards to the pipeline section between the abstraction works and the low-lift pump station, the rising main will not run 24/7 and will be switched off at times. When switched off, sediment can accumulate in the pipe and therefore a second pipe will be placed parallel to the rising main, which will be used to remove the silt in the rising main. The possible third pipe only becomes applicable when the development in Lephalale increases in the future, and a decision is made to increase the size of the scheme.	-	-
7.12	J. Coetzee stated that where the break pressure reservoir is planned to be in the corner of his property, currently has dolomites all over. D. Henning stated that geotechnical studies were conducted. F. Vogel stated that areas that contain dolomites are not good foundations and if dolomites are on site, then an alternative position might be required.	-	-
7.13	H. Pieters stated that when you enter Thabazimbi, you will see there is a floodline by the road, which was the water level when the area flooded before weirs were introduced. What potential flood risk is caused when the weir is constructed, how will you ensure the safety of the surrounding landowners, and how far upstream will the water be pushed. J. Kroon explained that the Vlieëpoort weir has a central section, and then the pump station and abstraction works is situated on the right. The central section of the weir will allow the water to overflow downstream, and takes the 1:100 year floodline into account. D. Henning explained that the weir is not being built to serve as an impoundment, but does increase the supply level upstream to a certain extent. The engineers ran models to determine what full supply level before and after the implementation of the weir. When the full supply level was determined, it was screened to see what possible impacts it will have to existing infrastructure upstream, where two possible impacts were identified mainly a railway crossing and the low level bridge upstream used by Kumba. There has been engagement with Kumba as there is a possibility that the low level bridge may become flooded.	-	-
7.14	B. Enslin stated that there will be situations along the route where the 12 month notification period will be too short, as the landowner will have to look for a new position to relocate the breeding camp and then move the	-	-



NO.	DESCRIPTION	ACTION	TARGET DATE
	wildlife, and he will have to also build new camps. He added that the EA will only be granted in February 2019, and only then will they be able to look at what is on the farms. He recommended that the provision is made for the specific farms that will require more time and those provisions must be included as part of the construction plan for the contractor.		
7.15	M. van Zyl asked B. Orban whether landowners will be compensated for the additional feed that they will have to purchase due to the breeding camp having to be made smaller. B. Orban stated that for the short term, a claim can be made. In the wildlife impact assessment report, it specifically states that the landowner will have to look at what the carrying capacity of the camps are and whether it will be able to support the wildlife within the camp. Decisions will have to be made to see what is optimal for the management of the farm, and if there is no other option, and in the short term you have to provide additional feed, then a substantiated claim can be made.	•	ı
7.16	A. Botha asked about the concerns of safety and fire during the construction period, will the police be involved, what process will be implemented. D. Henning stated that the EMPr has many provisions and mitigation measures in order to mitigate impacts such as security and fires during the construction and operation phases. A. Nelwamondo stated that in terms of to security, the whole construction servitude will be fenced off with controlled access to the servitude at all times, which will be managed by the contractor to the satisfaction of the engineer. With regards to the concern of fire, there will have to be a fire management plan before construction begins, which will contain precautionary measures and a protocol to be followed on site, including fire prevention machinery. As part of the health and safety plan for the project, one of the conditions is that the contractor also becomes part of the local fire services. There won't be people looking for employment at the construction servitude, but will occur at the designated labour desks are situated at the towns. D. Henning also added that if the EA is granted, the conditions stipulated in the EMPr and EIA becomes a legal obligation, which has to be followed during the construction and operational phases. The compliance is then monitored by the environmental manager, environmental officer, an independent ECO and CLO.	-	-
7.17	H. Pieters requested for a copy of the minutes of all the meetings held during the EIA phase. D. Henning explained that once they are finalised, the presentations will be appended to the minutes of the meetings, and will be sent through to the IAP.	Nemai	TBC
8.	Closure		
8.1	F. Vogel thanked the attendees for the participation and valuable inputs. The meeting was adjourned at 16:00.	-	-

Appendices
Appendix A – Attendance Register
Appendix B – Presentation



APPENDIX A

ATTENDANCE REGISTER



NEMAI CONSULTING	ATTENDANCE REGISTER - EIA Phase Public Meeting	Queries:	Donavan Henning ★ 011 781 1730 □ 011 781 1731 □ donavanh@nemai.co.za
Clients:	water & sanitation	Project Name:	Mokolo and Crocodile River (West) Water Augmentation Project (Phase 2A) (MCWAP-2A)
Openia.	Department APRICA A HEW WELD OF WEIGHT	Project No.:	10580
Date:	10 October 2018	Time:	13:00 17:00
Chairperson:	F. Vogel	Place:	Kumba Bioscope Hall, Thabazimbi

Representative Name and Surname	Name of Organisation	Designation	Contact Details	Sign	Apologies
Fanie Vogel		Meeting Chairman	1 082 325 3519 ■ Fanie.vogel@gmail.com		
Ronald Gillmer	DWS	Chief Engineer: Options Analysis	23 012 336 6933 ≰ 082 791 0833 ⋈ GillmerR@dws.gov.za	Br	
Hannes Pretorius	DWS	Area Manager: Hartbeespoort	13 012 253 1093 ■ 082 806 3681 ■ PretoriH@dws.gov.za		
Petrus Venter	DWS	Deputy Regional Director: North West	■ 012 253 1026 ■ 082 807 6098 ■ VenterP@dws.gov.za		
Rens Botha	DWS -Limpopo-North West -Prote-CMA Prot. Ops.	Chief Engineer: Water Resources Management	☎ 012 392 1308 ★ 082 808 9560 BothaR@dws.gov.za	RB	
Azwianewi Nelwamondo	тста	Environmental Manager	012 683 1200 082 809 5101 ANelwamondo@tcta.co.za		
Kgopotso Mabitsela	TCTA	Project Manager			
Thembani Mashiane	TCTA	Project Coordinator	13 012 683 1223 1 078 696 2564 ■ tmashiane@tcta.co.za		

Representative Name and Surname	Name of Organisation	Designation	Contact Details	Sign	Apologies
Andries Thebe	тста	Land Acquisition Manager	1 012 683 1200 1 athebe@tcta.co.za		
Segomotso Kelefetswe	TCTA		3 012 683 1200 1 ⊗ SKelefetswe@tcta.co.za		
Thato Shale	TCTA	Social Specialist	23 012 683 1229	tall	
Minenthle Luthuli	тста			-	
Jaap Kroon	TCTA/Aurecon	MCC	1 083 627 5911 □ 1 083 627 5911 □ jaap@kroon.co.za	Agga-	
Johan Pienaar	мсс	Project Manager	13 012 643 0670 • 082 808 7166 □ johanpie@mcwap.co.za	11	
Christian Van Der Hoven	Nemai Consulting	EIA Assistant	© 011 781 1730	4	
Daniel Ramosa	Nemai Consulting	EIA Public Participation	☎ 011 781 1730 t	P	
Donavan Henning	Nemai Consulting	EIA Project Leader		de	
Oltasta ST	- Ans	CET	3015790142C	9	
tohafqiei Phamp	Nemai Index	Eldosse	8 01/ 75/ 1730 Nuncfquelfero.ve.	in Al	fe.
A Gours	Index	EIA		6/1	U

R-PRO-PAR|20150317

2 | 16

Representative Name and Surname	Name of Organisation	Designation	Contact Details	Sign	Apologies
BON ORBAN	NAGRO	LEOLOGY	083400-(031		
Johann Coetze	Johann Coetzer	/	© 0632797524	Lactee	
Gerhard HAUS	u	4	0494555423		
ALLAN JORDAN	SAND SPOR	11	© 083 5149689		
MICHIEL ERIFOR		- n	B 083 2537881	· Blue	
Mathes varily	karoabult	Farmer	083 1689557	200	
M. SCHRENK	SECF	"	MARIUSSCHRENKE GMA	I. Com	
MICHAEL VHITE	BETHEL FARMS	A1	THADAMET. CO.ZA	1th	
Bearing Erran	SECUTIONEWINEH	UALUER	\$ CSQ 9726243	on Dh	
Bally NKO150	+3elly	11	0828691169	1 MANTO	
THABO MOGOTLANE	TELNETHOLDNES	DIRECTOR	THABOUTELNETHOLDINGS CO. 0829516499	2A Sh	

Representative Name and Surname	Name of Organisation	Designation	Contact Details	Sign	Apologies
A. Man Mage	MITSU	Disector	8 076 831 8495	APL	
B. Nkono	Ben Nouvo Ptg	DIREGOR	Φ Φ99 0718914855	All po	
JOHNW POTUSIOO	MCHENBERAH	owvet	1 CON NOT BE HER	Jr.	
KAREL MEGOPOY	RBC		& Komogopodi@gmail.com	K-leurely -	
AMALOA BARUNO	DI LENF	owner	1 leon.fauche e lafrice	1. com	
Koes Scrunx	Keekyos		8	B	
Speck	DUNK	ound	= 6 20-18:4/109.com	Me	
Maleasenya RJ	Dept of Agric	Nat Res. Tech	onto pot 4483 . com	1000	7
Holy Richardson	Dippat	anner	083765 8900 Heilalclingategmail.com	in	
Ans# Ohe	tarrolado	owner	ansabothal@g mail-com 07/ 9938382	Hu	
Human Pietus	c,	v	1 071 9738587.		

APPENDIX B

PRESENTATIONS



NEMAI CONSULTING	KONSEPNOTULE Omgewingsimpakbepaling: Openbare Vergadering – Thabazimbi	Navrae:	Donavan Henning ☎ 011 781 1730 ☑ 011 781 1731 ☑ donavanh@nemai.co.za
Water & sanitation Department: Were given Sanitation REPUBLIC OF SOUTH AFRICA A new word for water		Projek Naam:	Mokolo en Krokodilrivier (Wes) Wateraanvullings Projek (Fase 2A) (MKWAP- 2A)
Datum:	10 Oktober 2018	Tyd:	13:00 – 17:00
Voorsitter:	F. Vogel	Plek:	Kumba Bioskoopsaal, Thabazimbi

<u>LW:</u> Die notule is nie verbatim weergawe van die besprekings nie maar eerder 'n opsomming van die belangrike besprekings tydens die vergadering.

Teenwoordig

Verwys na die teenwoordigheidslys aangeheg as Bylaag A.

NR.		BESKRYWI	NG	AKSIE	TEIKEN- DATUM
1.	Opening en Ve				
1.1	F. Vogel het alr Die Openbaaanbiedingsbydraes in Die vergade Proses vir de Wateraanvers Belangrike van die OIE	-	-		
2.	Teenwoordigh	eid en Verskonings			
	Geen verskonings was opgemerk nie. F. Vogel het die lede van die projekspan voorgestel, soos hieronder getabuleer.				
	DWS	Applikant	R. Gillmer		
2.1	тсто	Implementeringsagent	K. Mabitsela A. Nelwamondo A. Thebe T. Shale	_	-
	мсс	Tegniese span	J. Kroon		
	Nemai	OIB Praktisyn	D. Henning C. van der Hoven		
		Spesialiste	A Gouws (Landbou) A Phamphe (Ekologie) B Orban (Wild) C Chidley (Sosio-ekonomies)		



NR.	BESKRYWING	AKSIE	TEIKEN- DATUM
3.	Doelwitte van en Reëls vir die Vergadering		
3.1	 F. Vogel het aangedui dat die doelwitte van die Openbare vergadering die volgende insluit: Om 'n oorsig van die voorgestelde MKWAP-2A te voorsien; Om die status van die Omgewingsimpakbepaling (OIB) aan te bied; Om 'n oorsig van die Konsep OIB-verslag vir die voorgestelde MKWAP-2A Wateroordragskema te voorsien; Om 'n oorsig van die Konsep Omvangsbepalingsverslag vir die voorgestelde Leengroewe te voorsien; en Om 'n geleentheid vir projekverwante besprekings te bied. 	-	-
4	Projek Oorsig		
wetgewin	meld dat die inhoud van die Konsep Omgewingsimpakbepalingsver ig van die Republiek van Suid Afrika (RSA) voorkeur neem oor enige aa gedurende die vergadering, sou daar 'n konflik bestaan.		
4.1	Konteks		
4.1.1	Aanbieding is deur J. Kroon gedoen wat die volgende hoofpunte ingesluit het: Verstaan RSA se waterskaarste; Nasionale reënval en potensiële verdamping; Internasionalegedeelde watergebiede; Projek oorsig. Sektorale watergebruik; Rekonsiliasie strategie studies; Energie en water vir energie; Nasionale ontwikkelingsvereistes; Rol en funksie van bestaande NWHBI om MKWAP te ondersteun; Voorgestelde MCWAP (Nuwe NWHBI); Belangrike tegniese OIB-kwessies; en Institusionele reëlings na implementering.	-	-
5	Omgewingsimpakbepalingsverslag – Wateroordragskema		
5.1	Oorsig van die konsep OIB verslag	-	-
5.1.1	Aanbieding is deur D Henning gedoen wat die volgende hoofpunte ingesluit het: OIB-Proses — Wateroordragskema-infrastruktuur; Inhoud van die OIB verslag; Omgewingsregsraamwerk; Projek Beskrywing; Alternatiewe; Profiel van die ontvangsomgewing; Spesialisstudies; Impakbepaling en versagtingsmaatreëls; Openbare deelname; en Gevolgtrekkings en aanbevelings.		
5.2	Spesialis studies	-	-
5.2.1	A. Phamphe het 'n opsomming van die Terrestriële Ekologiese Impakstudie aangebied;		



NR.	BESKRYWING	AKSIE	TEIKEN- DATUM
	 C. Chidley het 'n opsomming van die Sosio-ekonomiese Impakstudie aangebied; B. Orban het 'n opsomming van die Wild Impakstudie aangebied; en A. Gouws het 'n opsomming van die Landbou impakstudie en Vleiland Impakstudie aangebied. 		
6	Omvangsbepalingsverslag – Leengroewe		
6.1	Oorsig van die Konsep Omvangsbepalingverslag	•	-
6.1.1	D. Henning het die volgende aangebied:Inhoud van die Omvangsbepalingverslag; enProgram.		
7.	Bespreking		
7.1	G. Bauer het genoem dat, soos hy alreeds voorheen geopper het tydens die vergaderings in die Omvangbepalingsfase, dat daar ongeveer 200 hektaar van natuurlike habitat op die restantgedeelte en gedeelte 10 van die plaas Mooivallei 342 is. Tans is die vrye wild geleë noordoos van die pyplynroete en die diere gebruik die Krokodilrivier as 'n waterbron wat gedurende die konstruksietydperk sal verhinder word. Daarom sal tydelike toegang tot die rivier of watervoorsiening benodig word en dit moet vir die gedeelte van die pyplyn gedurende konstruksie gehandhaaf word. D. Henning het gesê dat in hierdie gedeelte, fragmenteer die pyplyn die eiendom en dus verhinder dit die korridor wat die diere gebruik om toegang tot water te verkry. Die begrip is dat toegang gehandhaaf moet word en in ag geneem moet word in die beplanning van die konstruksie, en dit kan ook selfs as 'n voorwaarde van die omgewingsmagtiging ingesluit word, en sal opgeneem word in die voorwaardes van die omgewingsbestuurprogram, om geïmplementeer te word tydens konstruksie.	-	-
7.2	 B. Enslin het gesê dat die wild spesialis die aanbeveling gemaak het dat 'n 12 maande voorafgaande kennisgewing aan die grondeienaars gegee word wat hul teel kampe op die plase moet skuif. Sy aanbeveling is dat meer as 12 maande gegee word weens die ingewikkeldheid om kampe op plase te skuif. D. Henning het gesê dat beste praktyk is om grondeienaars 'n minimum van 12 maande te gee, wat TCTO moet oorweeg. A. Nelwamondo het verklaar dat 12 maande kennisgewing aan die grondeienaars gegee kan word tydens TCTO se aanvang van grondverkryging en aanstelling van die kontrakteur. 	-	-
7.3	B. Enslin het gevra of naasliggende eiendomme wat teen die heining grens, wat direk deur die konstruksie serwituut geraak sal word, ook in kennis gestel en vergoed word deur TCTO om die kampe te verskuif voordat konstruksie begin. A. Thebe het gesê dat dit tydens die konstruksieperiode deur TCTO oorweeg sal word en beoordeel word, wanneer dit verkry word.	-	-
7.4	C. Vos het gesê dat indien die pyplyn op die serwituutpad langs sy plaas gebou word, maak nie saak watter kant die pyplyn gebou word nie, sal die wild op sy plaas steeds deur die konstruksie serwituut geraak word	-	-



NR.	BESKRYWING	AKSIE	TEIKEN- DATUM
	en sal TCTO in staat wees om te verseker dat daar geen probleme sal wees nie.		
	A. Thebe het gesê dat indien daar voldoende bewyse is, 'n eis ingedien kan word.		
	A. Nelwamondo het verklaar dat die kennisgewing aan alle direkte en aangrensende geaffekteerde grondeienaars verskaf sal word.		
	C. Vos het bygevoeg dat wat gesê word en wat eintlik op die grond gebeur, nie dieselfde is nie en dat hy dit al voorheen ervaar het.		
	A. Botha het gesê dat dit in die voorlegging genoem is dat die stof op die terrein gedurende konstruksietydperk bestuur sal word deur die gebruik van water of chemiese onderdrukking. Sy het gevra watter soort chemikalieë tydens konstruksie gebruik gaan word.		
7.5	D. Henning het verduidelik dat hulle geen chemikalieë sal gebruik wat besoedeling kan veroorsaak nie. Die norm is om 'n watertenk te gebruik wat die paaie te bespuit om stof te bestuur. Die toegang tot water sal egter minimaal langs die roete wees, daarom kan alternatiewe metodes benodig word, soos die gebruik van polimere wat aan die stofdeeltjies bind. Daar sal ook terrein monitering wees vir lugkwaliteit, waar stofbakke gebruik sal word om te meet teen die standaarde wat in wetgewing en die omgewingsbestuursprogram voorgeskryf word.	-	-
7.6	M. Schrenk het geopper dat hy die liggingskaart van die meetwalle stroomop van die Vlieëpoort stuwal benodig (Paul Hugo, Sandrivier en Bierspruit). Hy het ook 'n elektroniese afskrif van die verslae versoek omdat die hardekopie te groot is om in die openbare biblioteek te lees.	Nemai	
	D. Henning het gesê dat die liggingskaarte en 'n skakel na die webwerf om toegang tot die elektroniese weergawe van die konsepverslae te verkry, voorsien sal word.		
	H. Pieters het verklaar dat hy van Marikana afkomstig is en het al voorheen baie probleme met soortgelyke projekte in die gebied gehad, maar die grootste probleem was, wie kontak jy om hulp te kry? Hy het versoek dat die lys van daardie kontakbesonderhede van die nodige partye verskaf moet word. Hy het gehoor dat daar tydens die konstruksietydperk met plofstof gewerk sal word en het gevra met watter frekwensie sal die vibrasies deur die grond gaan en watter effek dit op die wild sal hê, indien die wild hul heinings breek, hoe sal dit bestuur word. Hy het ook bygevoeg dat as gevolg van die vibrasies, baie probleme ontstaan in gebiede wat dolomiet het as gevolg van die seismiese aktiwiteit wat deur plofstowwe veroorsaak word.		
7.7	D. Henning het verduidelik dat Nemai Consulting die kontakpersoon vir die Omgewingsimpakbepaling-fase is, dan word die omgewingsmagtiging toegestaan en die appèlproses beëindig, dan sal die kontak persoon TCTO word, aangesien hul die implementeringsagent van die projek is. Dan sal daar gedurende die konstruksietydperk twee kontakte wees. Die eerste sal die gemeenskapsbeheerdersbeampte wees wat op die perseel sal wees en kan direk deur die publiek gekontak word. Die persoon sal dan die geval opteken en dit sal gekategoriseer word op grond van die erns van die impak en 'n teikendatum sal ingestel word om die probleem op te los. Dan is daar ook 'n onafhanklike omgewingsbeheerbeampte wat oor insidente sal rapporteer, wat nie die voorwaardes wat in die omgewingsbestuurprogram en omgewingsmagtiging voorgeskryf is,	-	-



NR.	BESKRYWING	AKSIE	TEIKEN- DATUM
	volg nie. Die omgewingsbeheerbeampte rapporteer dan die probleem aan die implementeringspan en as hulle nie die probleem oplos nie, kan die omgewingsbeheerbeampte dit aan die Departement van Omgewingsake en die Groen Skerpioene voorlê. Tydens die bedryfsfase sal die kontak persoon die Departement van Water en Sanitasie word.		
	J. Kroon het aanbeveel dat 'n afdeling in die Omgewingsimpakbepalingverslag voorsien word wat presies verduidelik wie die owerheid van elke fase van die projek is, sowel as 'n kontakpersoon.		
	A. Nelwamondo het bygevoeg dat, nadat die omgewingsmagtiging toegestaan is, kennis gegee sal word aan die geïnteresseerde en geaffekteerde partye wat al die nodige kontakbesonderhede sal bevat.		
	F. Vogel het bygevoeg dat met betrekking tot die plofstowwe tydens konstruksie, al die skietwerk sal plaasvind volgens die ingenieurs se spesifikasies.		
	J. Kroon het verklaar dat die ingenieurs spesifikasies sal hê vir die gebruik van plofstowwe en die kontrakteur moet bewys lewer dat hy dit kan doen. Daar sal monitering en toetse wees om die metodologie te goedkeur voordat daar ekstensiewe skietwerk op die terrein plaasvind.		
	D. Henning het ook genoem dat gedetailleerde geotegniese studies in die ontwerpfase uitgevoer sal word om te bepaal wat die presiese geologiese en grondtoestande op die terrein is.		
7.8	H. Pieters het verduidelik dat die pyplyn ongeveer 3 m in deursnit is, en het gevra watter druk in die pyp sal wees want die moeilikheid is wat gebeur as die pyp bars.	-	-
	H. Richardson het verduidelik dat sy by die Sandrivier woon, naby die meetwal. Haar bekommernis is dat sy daardie toegangspad agter haar plot gebruik, wat oor die Sandrivier gaan, om by die ander kant van haar eiendom uit te kom met haar beeste en het gevra hoe sy by die ander kant van haar eiendom sal kan kom gedurende die konstruksieperiode.		
7.9	D. Henning het gesê dat daar in die omgewingsbestuursprogram voorsiening gemaak word om te verseker dat grondeienaars ten alle tye toegang tot hul eiendom sal hê. Diere sal ook toegang benodig om by hul waterbronne uit te kom. Tydens die periode wanneer TCTO begin om vir die serwituut te onderhandel as deel van die grondverkrygingsproses, sal voorwaardes vir die serwituut gestel word en sal ook die spesifieke voorwaardes vir elke eiendom insluit.	-	-
7.10	G. Bauer het gesê dat met betrekking tot die besorgdheid oor die impak van die konstruksie serwituut op die aangrensende eiendom, hy voorgestel het dat plase met teel kampe wat 150 m van die konstruksie serwituut geleë is, ook die 12 maande kennisgewing moet ontvang om te beplan en reëlings tref.	-	-
7.11	R. Holtzhausen het verklaar dat die Omgewingsimpakbepaling-verslag maklik afgelaai kon word, maar hy het probleme gehad met die groot bylaes, wat verdeel moet word. Hy het gesê dat daar in die verslag genoem word dat daar twee pype sal wees, en dan 'n moontlike derde pyplyn in die toekoms, is dit 'n fout of gaan dit gebeur. Hy het ook gevra of die pad wat die pyplyn volg, wat gebruik word om toegang te verkry tot die omliggende plase, deel van die 40 m-konstruksie serwituut sal wees, of 'n addisionele pad langs die bestaande serwituut gebou sal word.	-	-



NR.	BESKRYWING	AKSIE	TEIKEN- DATUM
	J. Kroon het verduidelik dat die stygleiding sal nie die voltyds werk nie en sal soms afgeskakel moet word. As dit afgeskakel word, kan die slik in die pyp ophoop en daarom word 'n tweede pyplyn parallel aan die stygleiding geplaas, wat gebruik sal word om die slik in die pyplyn te verwyder. Die moontlike derde pyp word slegs van toepassing wanneer die ontwikkeling in Lephalale in die toekoms toeneem, en daar word besluit om die grootte van die skema te vergroot.		
7.12	 J. Coetzee het gesê dat waar die drukbreekreservoir beplan word in die hoek van sy eiendom, is daar dolomiet. D. Henning het gesê dat geotegniese studies uitgevoer was. F. Vogel het gesê dat gebiede wat dolomiet bevat, nie goeie fondasies is nie en as dolomiet op die terrein is, dan sal 'n alternatiewe posisie vereis word. 	-	-
7.40	H. Pieters het verduidelik dat wanneer jy in Thabazimbi arriveer sal jy sien dat daar 'n vloedlyn naby die pad is, wat die watervlak was toe die gebied oorstroom het voordat die stuwal ingestel is. Watter moontlike oorstromingsrisiko word veroorsaak wanneer die stuwal gebou word, hoe sal jy die veiligheid van die omliggende grondeienaars verseker, en hoe ver stroomop sal die water terugstuur. J. Kroon het verduidelik dat die stuwal 'n sentrale deel het, en dan is die pompstasie en Ontslikkingswerke aan die regterkant. Die sentrale deel van die stuwal sal die water laat oorloop stroomaf, en neem die 1: 100 jaar vloedlyn in ag.		
7.13	D. Henning het verduidelik dat die stuwal nie gebou word om as 'n dam te dien nie, maar verhoog die voorsiening vlak tot 'n sekere mate stroomop. Die ingenieurs het modellering gedoen om te bepaal wat die volle toevoer vlak voor en na die implementering van die stuwal sal wees. Toe die volle toevoervlak bepaal is, is dit ondersoek om te bepaal watter moontlike impakte dit sal hê op bestaande infrastruktuur stroomop, waar twee moontlike impakte hoofsaaklik geïdentifiseer was, 'n spoorwegoorgang en 'n lae-vlakbrug wat deur Kumba gebruik word. Daar was al daaroor gekommunikeer met Kumba aangesien daar die moontlikheid bestaan dat die laevlakbrug oorstroom kan word.	-	-
7.14	B. Enslin het gesê dat daar situasies langs die roete sal wees waar die kennisgewingstydperk van 12 maande te kort sal wees, aangesien die grondeienaar moet soek na 'n nuwe posisie om die teel kampe te skuif en dan die wild daarna te skuif, en die eienaar sal ook die nuwe kampe moet bou. Hy het bygevoeg dat die omgewingsinligting eers in Februarie 2019 toegestaan sal word, en dan sal die span eers kan kyk na wat op die plase is. Hy het aanbeveel dat daar voorsiening gemaak word vir die spesifieke plase waar meer tyd benodig word en die bepalings moet ingesluit word as deel van die konstruksieplan vir die kontrakteur.	-	-
7.15	M. van Zyl het vir B. Orban gevra of grondeienaars vergoed sal word vir die bykomende voer wat hulle sal moet aankoop as gevolg van die teel kampe wat kleiner gemaak moet word. B. Orban het verklaar dat 'n eis vir die kort termyn gemaak kan word. In die wild impakassesseringverslag word dit spesifiek vereis dat die grondeienaar moet kyk na wat die drakrag van die kampe is en of dit die wild in die kamp kan ondersteun. Besluite moet deur die eienaar geneem word om te bepaal wat optimaal is vir die bestuur van die plaas, en as daar geen ander opsie is nie, en op kort termyn moet u addisionele voer verskaf, dan kan 'n gekwantifiseerde eis gemaak word.	-	-



NR.	BESKRYWING	AKSIE	TEIKEN- DATUM
	A. Botha het gevra oor die kommer van veiligheid en vuur gedurende die konstruksie periode, sal die polisie betrokke wees, watter proses sal geïmplementeer word?		
	D. Henning het gesê dat die omgewingsbestuurprogram baie voorsiening en versagtingsmaatreëls het om die impak van sekuriteit en vure tydens die konstruksie- en bedryfsfases te versag.		
7.16	A. Nelwamondo verklaar dat ten opsigte van sekuriteit, die hele konstruksie serwituut ten alle tye met beheerde toegang tot die serwituut afgesluit word, wat deur die kontrakteurder bestuur sal word tot bevrediging van die ingenieur. Met betrekking tot die kwessie van vure moet daar 'n vuurbestuursplan wees voordat konstruksie kan begin, wat voorsorgmaatreëls bevat en 'n protokol wat op die terrein gevolg moet word, insluitende vuur verhindering masjiene. As deel van die gesondheid- en veiligheidsplan vir die projek, is een van die voorwaardes dat die kontrakteur ook deel van die plaaslike brandweerdiens word. Daar sal nie arbeiders wees wat werk soek by die konstruksie serwituut nie, maar sal plaasvind by die aangewese arbeidslessenaar in die nabygeleë dorpe.		
	D. Henning het ook bygevoeg dat, indien die omgewingsmagtiging toegestaan word, die voorwaardes soos uiteengesit in die omgewingsbestuurprogram en Omgewingsimpakbepalingsverslag 'n wettige verpligting word, wat tydens konstruksie en bedryfsfases gevolg moet word. Die nakoming word dan deur die omgewingsbestuurder, omgewingsbeampte, 'n onafhanklike omgewingsbeheerbeampte en gemeenskapsbeheerbeampte gemoniteer.		
7.17	H. Pieters het vir 'n afskrif van al die notules van al die vergaderings wat tydens die omgewingsimpakbepaling-proses gehou is versoek. D. Henning het verduidelik dat sodra die notule gefinaliseer is, sal die aanbiedings aangeheg word aan die notule en sal na hom gestuur word.	Nemai	
8.	Afsluiting		
8.1	F Vogel het almal teenwoordig bedank vir hul positiewe deelname en waardevolle insette.	-	-
	Die vergadering het om 16:00 verdaag.		

Bylae
Bylaag A – Teenwoordigheidslys
Bylaag B – Aanbiedings



BYLAAG A

TEENWOORDIGHEIDSLYS



NEMAI CONSULTING	ATTENDANCE REGISTER - EIA Phase Public Meeting	Queries:	Donavan Henning ★ 011 781 1730 ■ 011 781 1731 □ donavanh@nemai.co.za
Clients:	water & sanitation	Project Name:	Mokolo and Crocodile River (West) Water Augmentation Project (Phase 2A) (MCWAP-2A)
Openia.	Opportunity New York of South AFRICA A new werd for water	Project No.:	10580
Date:	10 October 2018	Time:	13:00 17:00
Chairperson:	F. Vogel	Place:	Kumba Bioscope Hall, Thabazimbi

Representative Name and Surname	Name of Organisation	Designation	Contact Details	Sign	Apologies
Fanie Vogel		Meeting Chairman	1 082 325 3519 ■ Fanie.vogel@gmail.com		
Ronald Gillmer	DWS	Chief Engineer: Options Analysis	23 012 336 6933 ≰ 082 791 0833 ⋈ GillmerR@dws.gov.za	Br	
Hannes Pretorius	DWS	Area Manager: Hartbeespoort	13 012 253 1093 ■ 082 806 3681 ■ PretoriH@dws.gov.za		
Petrus Venter	DWS	Deputy Regional Director: North West	■ 012 253 1026 ■ 082 807 6098 ■ VenterP@dws.gov.za		
Rens Botha	DWS -Limpopo-North West -Prote-CMA Prot. Ops.	Chief Engineer: Water Resources Management	☎ 012 392 1308 ★ 082 808 9560 BothaR@dws.gov.za	RB	
Azwianewi Nelwamondo	тста	Environmental Manager	012 683 1200 082 809 5101 ANelwamondo@tcta.co.za		
Kgopotso Mabitsela	TCTA	Project Manager			
Thembani Mashiane	TCTA	Project Coordinator	13 012 683 1223 1 078 696 2564 ■ tmashiane@tcta.co.za		

Representative Name and Surname	Name of Organisation	Designation	Contact Details	Sign	Apologies
Andries Thebe	тста	Land Acquisition Manager	13 012 683 1200 1		
Segomotso Kelefetswe	TCTA				
Thato Shale	TCTA	Social Specialist		tale	
Minenthle Luthuli	тста		\$ 012 683 1226 t □ mluthuli@tcta.co.za	-	
Jaap Kroon	TCTA/Aurecon	MCC	13 1 083 627 5911 □ jaap@kroon.co.za	Agga-	
Johan Pienaar	мсс	Project Manager	13 012 643 0670 ★ 082 808 7166 B johanpie@mcwap.co.za	11	
Christian Van Der Hoven	Nemai Consulting	EIA Assistant	■ 011 781 1730	4	
Daniel Ramosa	Nemai Consulting	EIA Public Participation	23 011 781 1730 1		
Donavan Henning	Nemai Consulting	EIA Project Leader	\$ 011 781 1730 ★ 082 891 0604 ■ donavanh@nemai.co.za	de l	7
Oltasta ST	- Ans	CET	1015290142 10077778	9	
Aurafqiei Phamph	Nemai Index	Eldosse	# 01/ 78/ 1730 * Aunafquellano.val.	n Al	Ac.
A Gours	Index	EIA		6/1	1

R-PRO-PAR|20150317

2 | 16

Representative Name and Surname	Name of Organisation	Designation	Contact Details	Sign	Apologies
BON ORBAN	NAGRO	LEOLOGY	083400-(031		
Johann Coetze	Johann Coetzer	/	© 0632797524	Lactee	
Gerhard HAUS	u	4	0494555423		
ALLAN JORDAN	SAND SPOR	11	© 083 5149689	W.	
MICHIEL ERIFOR		- n	B 083 2537881	Mues	
Mathes varily	karoabult	Farmer	083 1689557	200	
M. SCHRENK	SECF	"	MARIUSSCHRENKE GMA	I.Com	
MICHAEL VHITE	BETHEL FARMS	A1	THADAMET. CO.ZA	1th	
Bearing Erran	SECUTIONEWINEH	UALUER	\$ CSQ 9726243	on Dh	
Bally NKO150	+3elly	11	0828691169	1 Minaso	
THABO MOGOTLANE	TELNETHOLDNES	DIRECTOR	THABOUTELNETHOLDINGS CO. 0829516499	ZA Sh	

Representative Name and Surname	Name of Organisation	Designation	Contact Details	Sign	Apologies
A. Man Mage	MITSU	Disector	8 076 831 8495	APL	
B. Nkono	Ben Nouvo Ptg	DIREGOR	Φ Φ99 0718914855	all pa	
JOHNW PETUSIOO	MCHENERAH	owvelt	1 CON NOT BE HER	J.	
KAREL MEGOPOY	RBC		& Komogopodi@gmail.com	K-leurely -	
AMALOA BARLING	DI LENF	owner	1 leon.fauche e lafrice	1. com	
Koes Scrunx	Keekyos		8	B	
Speck	DUNK	ound	= 6 20-18:4/109.com	Me	
Maleasenya RJ	Dept of Agric	Nat Res. Tech	onto pot 4483 . com	1000	7
Holy Richardson	Dippat	anner	083765 8900 Heilalclingategmail.com	in	
Ans# Ohe	tarracado	owner	ansabothal@g mail-com 1071 9938382	Hu	
Human Pietus	c,	v	ansalothlegmal-com 1071 9988887.		

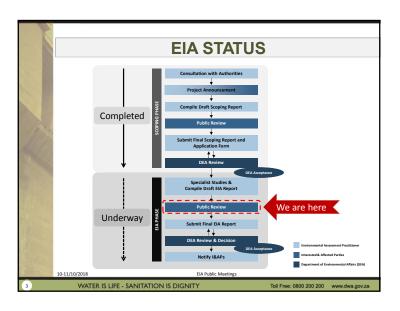
BYLAAG B

AANBIEDINGS



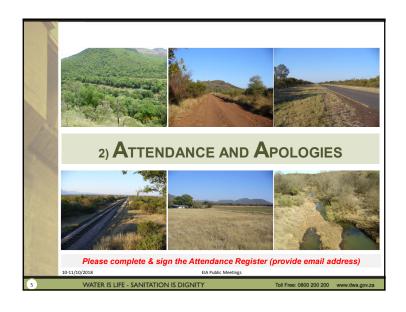
MKWAP-2 EIA 10-11/10/2018

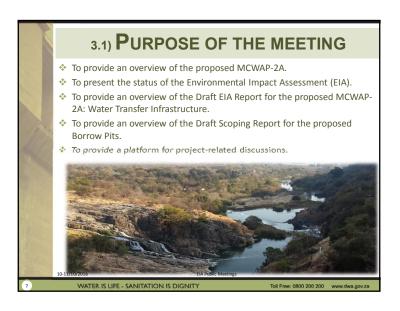


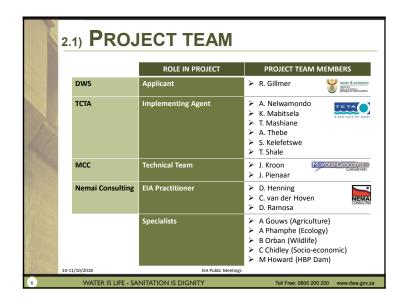




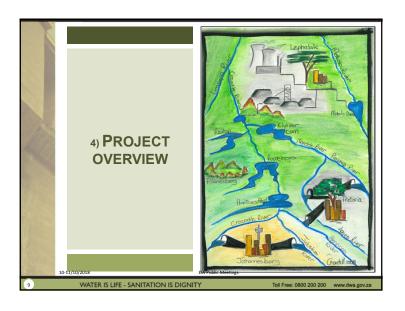





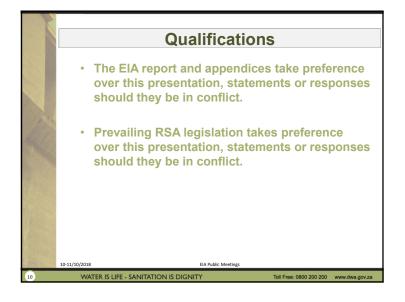







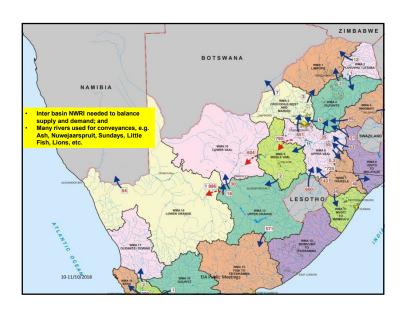


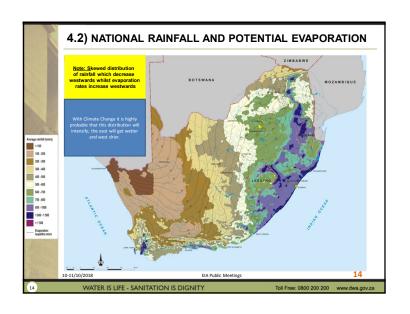




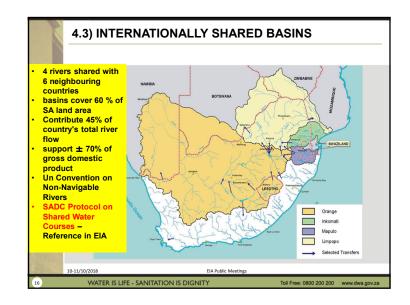


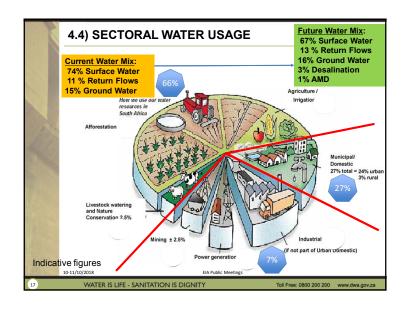
4.1) UNDERSTANDING RSA'S WATER SCARCITY - Southern Africa is semi-arid for the most part — 30th driest country in the world - Spatial distribution of run-off uneven - Need dams to store water to carry over from wet years to dry years but we are reaching our limits - Require complex infrastructure to convey water to demand centres - Going further a field to meet the growing demand - Improved evaluation of options to reconcile demand and supply, e.g. Reconciliation Strategies






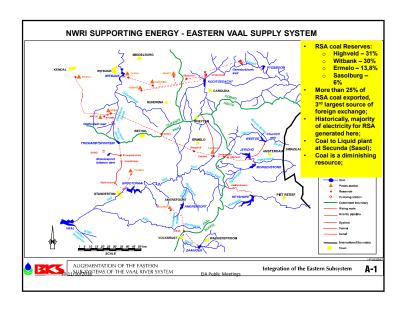
10-11/10/2018









4.5) RECONCILIATION STRATEGY STUDIES • Develop future water requirement scenarios in consultation with users (2008, 2012 and 2015) – During the previous Public Meetings Mr. van Rooyen presented the 2015 Recon demonstrating the availability of water for the proposed MCWAP-2A. Presentations are included in EIA. Refer to DWS website for 2015 Recon. • Investigate all possible water resources and other interventions • Investigate all possible methods for reconciling the requirements with the available resources • Make recommendations for development and implementation of interventions









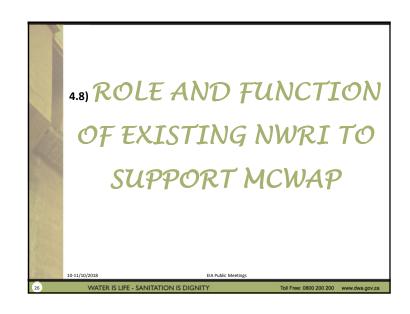
The Integrated Resource Plan in the RSA context is not the Energy Plan - it is a National Electricity Plan. It is a subset of the Integrated Energy Plan. The IRP is also not a short or mediumterm operational plan but a plan that directs the expansion of the electricity supply over the given period; DWS follows the latest approved IRP issued in 2010; New draft IRP issued on 27 Aug 2018, 60 days for comments. It includes inter alia renewables, coal and nuclear as part of the electricity mix over the given period. 6 Sept 2018 Eskom received Authorisation for FGD for Medupi.




MKWAP-2 EIA 10-11/10/2018













MKWAP-2 EIA 10-11/10/2018










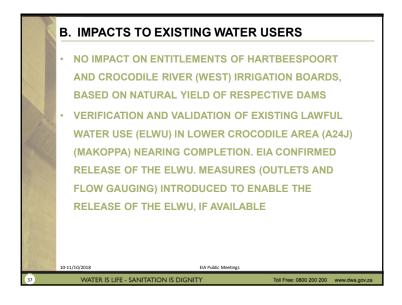












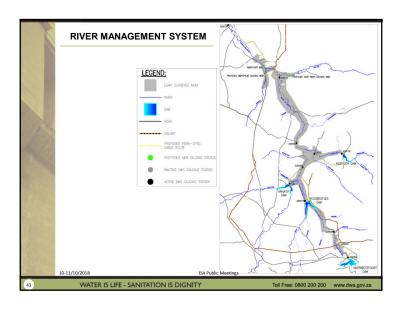











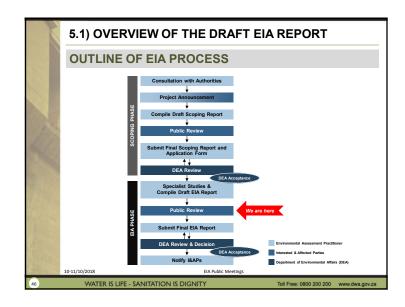

























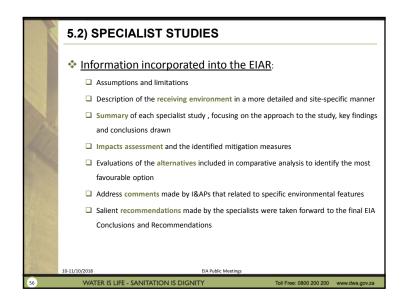











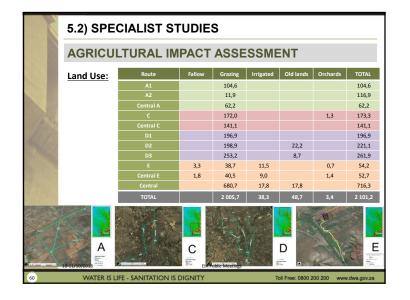
























Public Meetings


16

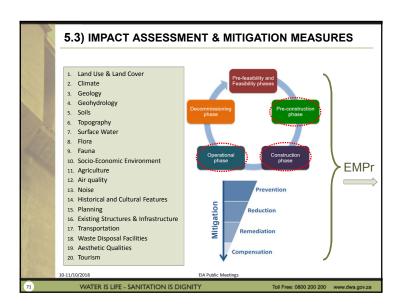





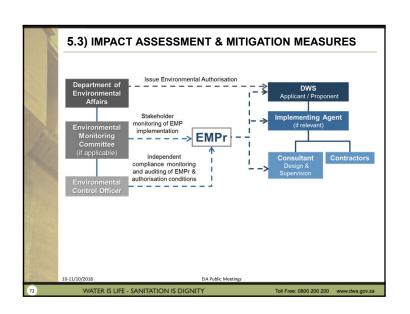





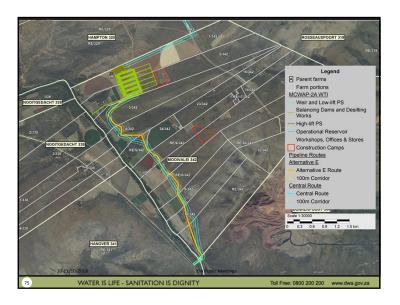







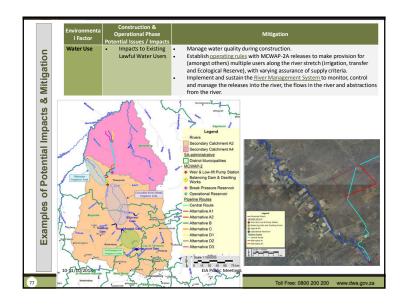




















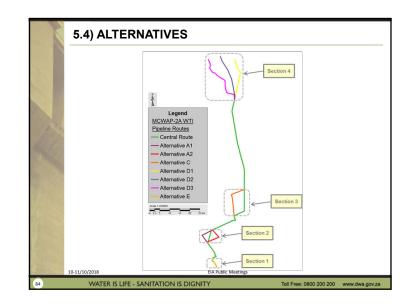





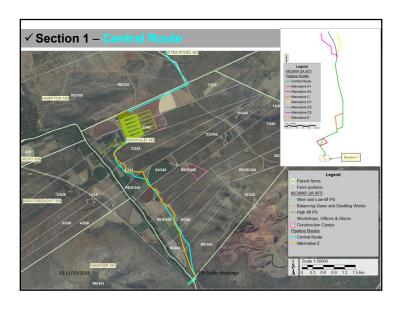


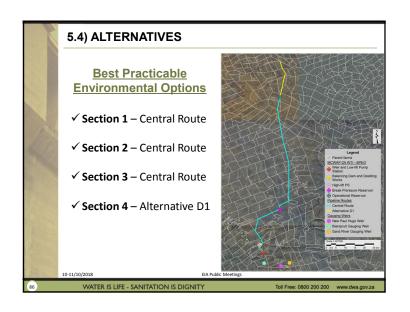


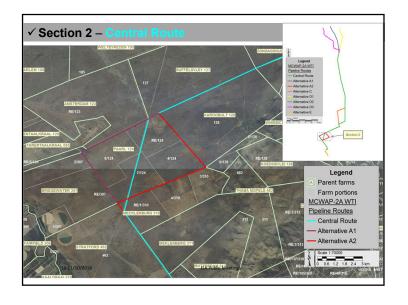


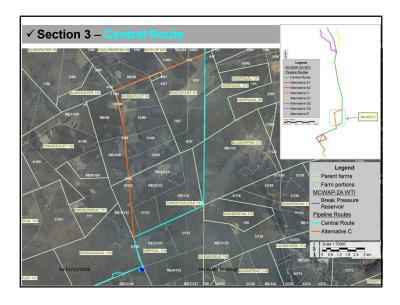


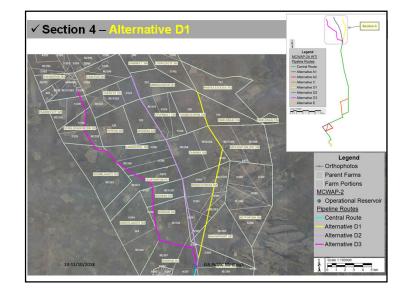


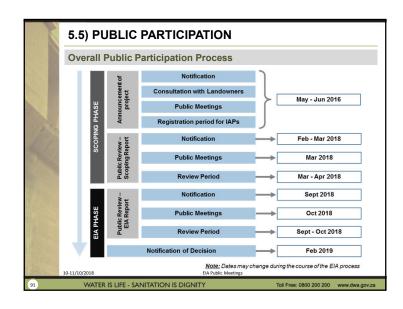








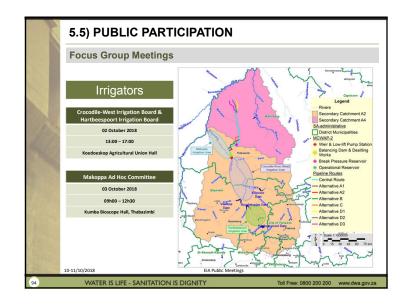


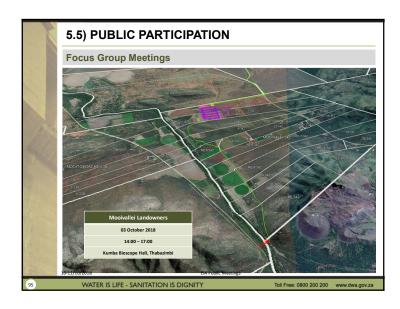





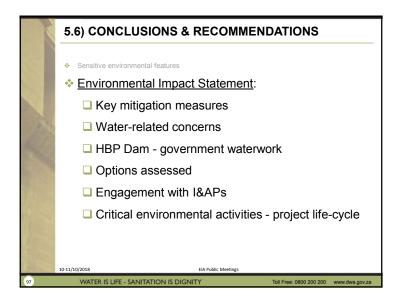










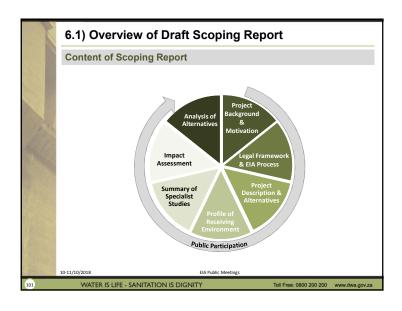




















NEMAI CONSULTING	DRAFT MINUTES EIA Phase Public Meeting - Lephalale	Queries:	Donavan Henning
Clients:	Water & sanitation Department: Water and Sanitation REPUBLIC OF SOUTH AFRICA A new word for water	Project Name:	Mokolo and Crocodile River (West) Water Augmentation Project (Phase 2A) (MCWAP-2A) 10580
Date:	11 October 2018	Time:	9:00 – 13:00
Chairperson:	D. Henning	Place:	Grootgeluk Conference Room, Mogol Club, Lephalale

<u>LW:</u> These minutes are not intended as a verbatim transcript of the meeting, but rather as a summary of the salient discussions which took place.

Attendance

Refer to the completed Attendance Register contained in Appendix A.

NO.		DESCRIPTION	ON	ACTION	TARGET DATE
1.	Opening and V	Velcome			
1.1	D Henning ope emphasised the • The public the text in t their langua • The public Assessmer River (Wes 2A); and • Matters rais Responses	-	-		
2.	Attendance an				
	No apologies were noted at the meeting. D. Henning introduced the following members of the project team: Organisation Role Representatives				
	DWS	Applicant	R. Gillmer		
2.1	ТСТА	Implementing Agent	K. Mabitsela A. Nelwamondo T. Shale M. Luthuli	-	-
	мсс	Technical Team	J. Kroon		
	Nemai Consulting	Environmental Assessment Practitioner	D. Henning C. van der Hoven		
		Specialists	A Gouws (Agriculture) A Phamphe (Ecology) B Orban (Wildlife)		



NO.	DESCRIPTION	ACTION	TARGET			
NO.	DESCRIPTION	ACTION	TARGET DATE			
3.	Purpose of the Meeting					
3.1	 D. Henning indicated that the purpose of the meeting included the following To provide an overview of the proposed MCWAP-2A; To present the status of the EIA; To provide an overview of the draft EIA Report for the proposed MCWAP-2A: Water Transfer Infrastructure; To provide an overview of the draft Scoping Report for the proposed MCWAP-2A: Borrow Pits; and To provide a platform for project-related discussions. 	-	-			
4	Project Overview					
	n takes preference over any of the presentations or answers provided dur					
4.1	DESCRIPTION DESCRIPTION ACTION TARGET DATE Purpose of the Meeting D. Henning indicated that the purpose of the meeting included the following To provide an overview of the proposed MCWAP-2A; To provide an overview of the fart EIA Report for the proposed MCWAP-2A: To provide an overview of the draft EIA Report for the proposed MCWAP-2A: Water Transfer Infrastructure; To provide an overview of the draft EIA Report for the proposed MCWAP-2A: Water Transfer Infrastructure; To provide an overview of the draft EIA Report and prevailing Republic of South Africa (RSA) takes preference over any of the presentations or answers provided during the meeting, should at arise. Context J. Kroon presented the following: Understanding RSA's water scarcity; National rainfall and potential evaporation; Internationally shared basins; Sectoral water usage; Reconciliation strategy studies; Energy and water for energy; National development imperatives; Role and function of existing NWRI to support MCWAP; Proposed MCWAP (New NWRI); Key technical EIA issues; and Institutional arrangements following implementation EIA – Water Transfer Infrastructure Overview of the Draft EIA Report D. Henning presented the following: Content of the EIA Report; Project Description; Alternatives; Project Description; Alternatives; Profice to the EIA precess; Content of the EIA Report; Profice to the receiving environment; Specialist studies; Impact assessment and mitigation measures; Public participation; and Conclusions and recommendations. Specialist Studies A. Phamphe presented a summary of the Terrestrial Ecological Impact Assessment;					
4.1.1	 Understanding RSA's water scarcity; National rainfall and potential evaporation; Internationally shared basins; Sectoral water usage; Reconciliation strategy studies; Energy and water for energy; National development imperatives; Role and function of existing NWRI to support MCWAP; Proposed MCWAP (New NWRI); Key technical EIA issues; and 	•	-			
5	EIA – Water Transfer Infrastructure					
5.1	Overview of the Draft EIA Report	-	-			
5.1.1	 MCWAP-2A components; Outline of the EIA process; Content of the EIA Report; Environmental Legal Framework; Project Description; Alternatives; Profile of the receiving environment; Specialist studies; Impact assessment and mitigation measures; Public participation; and 					
5.2		-	-			
5.2.1						



NO.	DESCRIPTION	ACTION	TARGET DATE
	B. Orban presented a summary of the Wildlife Impact Assessment.		
6	EIA – Borrow Pits		
6.1	Overview of the Draft Scoping Report	-	-
6.1.1	 D. Henning presented the following: Content of the Draft Scoping Report; and EIA Programme. 		
7.	Discussion		
7.1	P. du Plessis stated that the conditions of the roads are very important and how will they be dealt with during the construction and operational phase. D. Henning indicated that before construction commences, a baseline study will have to be carried out on all roads to determine the current status of the roads. Some roads won't be acceptable for use during construction and will have to be upgraded. It is planned to use only the construction servitude for access, however, public roads will have to be utilised in order to get to certain points along the pipeline. The requirements of the roads' authorities will need to be satisfied. Specific mitigation measures that deal with the use of roads are also included in the Environmental Management Programme (EMPr), which is appended to the Final EIA Report. The EMPr is a living document, which will be implemented during the pre-construction, construction and operational phase of the project.	-	-
7.2	 B. Enslin asked whether the current positioning of the construction camps can be shifted on the affected farms. D. Henning stated that the contractor will have to make a decision with regards to the final location and positioning of the laydown areas and construction camps. Final arrangements will have to be discussed and arranged with the affected landowners. The EIA provided indicative locations of the camp sites. No provision is made for accommodating labourers at the camps, only for security personnel. B. Enslin also asked where the accommodation camps will be for the staff. D. Henning stated that in the case of MCWAP Phase 1 accommodation was found in the surrounding towns or areas were leased from private landowners who offered accommodation. TCTA has requirements for the accommodation camps and laydown areas. 	-	-
7.3	A. Macheko stated that public participation is very important and everyone in Lephalale needs to know what is happening. He also added that many strikes occur due to poor consultation. As a member of the Environmental Justice Forum his concern is on the environmental side of this project. He has already seen the impact from Medupi and Matimba, and this new project will allow more coal-plants and mines in the future to come to our area. He expressed his concern for future generations. Marapong currently suffers from water shortages in the area, and yet the mines have a constant supply of water. He requested that the community must be more involved in projects that are currently happening in the areas, and the local municipality must be involved in the public participation.	A. Macheko	TBC



NO.	DESCRIPTION	ACTION	TARGET DATE
	D. Henning stated that the current database of Interested and Affected Parties for the EIA also includes NGO's and environmental interest groups who have specific environmental concerns, such as climate change and water. In terms of consultation, the project team attempted to schedule a meeting in Marapong to engage with that community, however, no venue was available. This can be discussed further with you after the meeting to see what options exist. A notice was placed in Marapong and a copy of the Draft EIA Report was also placed at the public library in Marapong.		
	D. Henning noted that this project is regarded as enabling infrastructure, which allows other developments that require water to take place in the Lephalale area. A meeting was held with the Department of Environmental Affairs (DEA) during which the project's potential cumulative impacts in relation to the water users' impacts on climate change was discussed. DEA indicated that the obligation is on the emitter to conduct the climate change study, as this is the source of the impact. D. Henning thanked A. Macheko for his participation and also requested that if he has his own database for the Marapong community, to please share it with the project team to include it in the overall database for the project.		
	A. Nelwamondo added that with regards to water usage, each user, such as the mines and municipalities, have different allocations for water usage and licences. If more water is required for the municipality, then they will have to apply for an increase in their water allocation. MCWAP-2A will ultimately double the water availability for Lephalale.		
7.4	F. Nkosi stated that Medupi and Exxaro are using more water, but the community is using less water. She noted that in Lephalale there is a sewage blockage every day and she asked why sewage can't be used in order to save water. She stated that the sewage water must be reused, and then water will be available for the municipality to provide to the local communities. The Constitution says that we have a right to water. It was not long ago that in Onverwacht there was a water shortage and alternative plans had to be made. The project states that by implementing the MCWAP-2A it will increase access to water in Lephalale to communities, however, the people in Marapong currently do not have any water and yet Medupi is running. If the communities had a pipeline from Zeeland Water Treatment Plant to Onverwacht and Marapong, then there will be access to water and the communities will benefit. All the new mines and power stations have access to all the water.	-	-
	D. Henning indicated that the matters raised pertain to water supply to local communities, which is a function of the municipality. He noted that the project team is not necessarily best placed to respond. He indicated that one of the water users identified by MCWAP-2A is the Lephalale Local Municipality. He noted that re-use is considered throughout the country.		
	J. Kroon added that MCWAP-2A intends to supply water to different areas. He noted that the quality of water from this proposed scheme is not suitable for human consumption. MCWAP-2A will free up water from the Mokolo system, which can then be used for domestic purposes R. Gillmer also explained that the municipality has plans in the future		
	with Exxaro and mines in order to improve water supply in Lephalale.		



NO.	DESCRIPTION	ACTION	TARGET DATE
	The community must liaise with the municipality in order to get feedback on future plans with regards to water supply to communities.		
7.5	E. Greyling thanked the project team for the detailed presentations. She indicated that the problem is that everyone has heard the same and seen the same promises and talks. She added that she hears what is being said, and this project will have a huge negative socio-economic impact for the area of Steenbokpan. Even the people who previously got work from the projects, did not benefit from it and you will see it at the next meeting in Steenbokpan. Eskom is using the FGD, however, what we need to understand is that they had an alternative and plans which could use a lot less water. The water that will be provided to the community from the Mokolo Dam will be at the same tariff as the water from MCWAP, and therefore the community is awaiting huge water price hikes. The community lives with the knowledge that the DEA is not here to defend our environment or our affairs. We all live here and we have all seen it happen. This project is a very well prepared horror story.	-	-
	D. Henning acknowledged the concerns raised, based on adverse impacts experienced by the community. He noted that the impacts that can potentially be caused by the proposed project were identified by the project team and mitigation measures were proposed to address these impacts. He further mentioned that there is recourse if the conditions of an Environmental Authorisation are not adhered to.		
	J. Kroon mentioned that the government sponsors the social use component of the water supply for domestic purposes and it will be different to the tariff of the commercial users.		
	B. Enslin stated that with regards to the "artificial water", the Johannesburg Mayor made a statement that R380 billion will be set aside in order to improve infrastructure in Johannesburg, as approximately 75% of infrastructure is old and failing. He asked if this had been taken into account for MCWAP-2A.		
7.6	R. Gillmer stated that the water in Johannesburg comes from the Vaal River system, and that their water losses are 30% due to old infrastructure. He noted that the thumb suck rule is that 60% of water used will come out as grey water, and fixing the infrastructure will not influence the flow to the works. He also mentioned that the returns flows in Lephalale will not be able to supply water to Lephalale.	-	-
7.7	J. Kroon asked if there were any suggestions in terms of how the vegetation removed during the construction phase of MCWAP-2A could benefit the town. He mentioned the example of De Hoop Dam, where some of the vegetation from de-bushing in the basin was provided to SANBI to conserve.	-	-
7.7	D. Henning stated that provision has been made for search, rescue and relocation of conservation worthy flora and fauna prior to construction. A. Gouws stated that some trees that were removed could also be used as firewood by the local community.		
7.8	as firewood by the local community. L. Sole stated that his focus was on environmental matters. He indicated that the management of waste and sanitation at construction camps should be of highest priority. He further noted that truck drivers bringing in heavy loads, who cannot drive back and end up staying close by, can cause impacts such as HIV/AIDS. He also mentioned that borrow pits needed to be rehabilitated after construction.	-	-



NO.	DESCRIPTION	ACTION	TARGET DATE
	A. Nelwamondo indicated that in the case of MCWAP Phase 1, where they had at most 800 workers on site, 700 were local labourers who resided in the existing residential areas. The skilled and semi-skilled labourers stayed in existing towns or camps provided by farmers. Every week the camp sites were inspected and problems needed to be rectified immediately. The municipality also asked for a list of all labour camps for MCWAP Phase 1 and also undertook inspections, and there were never any issues. The transport of heavy loads will be scheduled to allow sufficient time for the return trip. The contractor has to ensure that the suppliers stick to their schedules. For the borrow pits, there are currently 23 identified sites and during the construction and mining phase, activities will abode by the EMPr approved by the Department of Mineral Resources (DMR). Once mining has been completed a closure plan will be compiled and submitted to DMR for authorisation. Landowners will also be consulted. Once the closure plan is approved, the rehabilitation and reinstatement can start and once it is done the site will be inspected by the authorities and the landowner. With regards to sourcing of labour for the borrow pits, the maximum employment will be approximately only 5, who will be required for the operation of the borrow pits and handling of machinery.		
7.9	F. Nkosi stated that Lephalale has experienced an influx of many people. He indicated that there is no skills development taking place as part of the projects in Lephalale. He emphasised that there needs to be a transfer of skills. A. Nelwamondo stated that during the implementation of MCWAP Phase 1 and Medupi, many opportunities were created for local labourers. There was a lot of training, for example MCWAP Phase 1 trained 400 local labourers and it is believed that those skills are still available in the area. When it comes to employment, all job seekers can register at the labour desk with their certain skill sets. The problem arises when importing skilled workers from outside of the local area, it is the last resort only when the skills can't be sourced locally. It is not a definite that semi-skilled or skilled labour will be sourced from Gauteng. The priority for this project is to source locally. T. Shale added that the specifications for the contractors will provide instructions on the sourcing of local labour.	-	-
7.10	A. Macheko stated that the municipality should have assigned a ward councillor or municipal committee to assist with the participation of the project in Lephalale, and to introduce the project to the community. He noted that consultation with the communities is always a challenge. D. Henning noted that as a minimum, the public participation process needs to adhere to the requirements stipulated in the EIA Regulations. In the case of municipalities, representatives from the various municipal units were included in the database and consulted with during the course of the EIA. Copies of the Scoping and EIA Reports were also provided to the municipality. Dedicated authorities meetings were also held with officials from national, provincial and local government. The councillors from Thabazimbi and Lephalale were also identified from the Wards affected by the project. A. Nelwamondo added that the Lephalale Development Forum are given updates on the project to also inform local stakeholders in the area.	-	-
7.11	F. Nkosi stated that the project must do all it can to preserve indigenous trees for future generations.	-	-



NO.	DESCRIPTION	ACTION	TARGET DATE
	D. Henning indicated that mitigation measures related to the safeguarding of flora are provided in the EMPr.		
7.12	L. Sole stated that opportunities needed to be created for local businesses to benefit from the project.	-	-
7.13	B. Enslin requested the details of the landowners from the database that are affected by the Best Practicable Environmental Option (BPEO), as well as a copy of the maps of the final preferred route.		TBC
8.	Closure		
8.1	D. Henning thanked everyone for their participation and input.	-	-
	The meeting was concluded at 12:30.		

Appendices	-
Appendix A – Attendance Register	1
Appendix B – Presentation	1



APPENDIX A

ATTENDANCE REGISTER



NEMA	ATTENDANCE REGISTER – EIA Phase Public Meeting		Donavan Henning 10 11 781 1730 10 11 781 1731 10 11 1731 10 11 1731 10 11 1731 10 11 1731 10 11 1731 10 11 1731 10 11 1731 10 11 1731	
Clients:	water & sanitation Description	Project Name:	Mokolo and Crocodile River (West) Water Augmentation Project (Phase 2A) (MCWAP-2A)	
	Department of South AFRICA A new word for water	Project No.:	10580	
Date:	11 October 2018	Time:	9:00 - 13:00	
Chairperson:	D. Henning	Place:	Mogol Club, Grootgeluk Conference Room, Lephalale	

Representative Name and Surname	Name of Organisation	Designation	Contact Details	Sign	Apologies
Fanie Vogel		Meeting Chairman	\$ 082 325 3519		
Ronald Gillmer	DWS	Chief Engineer: Options Analysis	13 012 336 6933 1 082 791 0833 □ GillmerR@dws.gov.za	1m	
Hannes Pretorius	DWS	Area Manager: Hartbeespoort	© 012 253 1093 © 082 806 3681 ⇒ PretoriH@dws.gov.za		
Petrus Venter	DWS	Deputy Regional Director: North West	3 012 253 1026 § 082 807 6098 ☑ VenterP@dws.gov.za		
Rens Botha	DWS Limpopo-North West Proto CMA	Chief Engineer: Water Resources Management	☎ 012 392 1308 € 082 808 9560 ☐ BothaR@dws.gov.za		
Azwianewi Nelwamondo	TCTA	Environmental Manager	☎ 012 683 1200 € 082 809 5101 ☑ ANelwamondo@tcta.co.za	And	
Kgopotso Mabitsela	ТСТА	Project Manager		200	
Thembani Mashiane	TCTA	Project Coordinator	☐ 012 683 1223 § 078 696 2564 © tmashiane@tcta.co.za		

Representative Name and Surname	Name of Organisation	Designation	Contact Details	Sign Apolo	ogies
Andries Thebe	ТСТА	Land Acquisition Manager	☎ 012 683 1200	AT-	
Segomotso Kelefetswe	ТСТА		☎ C12 683 1200		
Thato Shale	тста	Social Specialist	☎ 012 683 1229 • tshale@tcta.co.za	And the second	
Minenthle Luthuli	тста		☎ 012 683 1226 ∮ ⊠ mluthuli@tcta.co.za	10	
Jaap Kroon	TCTA/Aurecon	MCC	13	Agen	
Johan Pienaar	мсс	Project Manager	23 012 643 0670	11	
Christian Van Der Hoven	Nemai Consulting	EIA Assistant	☎ 011 781 1730 ChristianVdH@nemal.co.za	AND I	
Donavan Henning	Nemai Consulting	EIA Project Leader	25 011 781 1730 ∮ 082 891 0604 ⊆ donavanh@nemal.co.zer)		
Ban Oran	Visito	£16006181	83400-031	00	
Danier		Enkeldracci	t E	Daye	
Della chellen	EXXHRO	Progect Warran	1 071 603 8844	· can Add .	4
A howeo		0		-8	

Representative Name and Surname	Name of Organisation	Designation	Contact Details	Sign	Apologie
Stampie NG	Exxalo	Man Gra	2 614763 9091 € 083 657 3080 B Stumbs, Net & Ex	Ans.com	
MARO Siste	AFUCA	CAMPAGNER	B Stupit. NEL & EX		
Yourdiza Xhoma		Program Officer	E nong@esthip.org 29		
Ashefore	Nemai	Edgin	Anhafare Peromaira	Maria	
= Greyling	Private		BOSZ8638696 Belanogt@gnail.com	Miller.	
DRIDIEIES MOCHE	· WEJE	Chairperon	0789245413 wej-fosum@gmailco	Medin	
Ofentse Motshame	Balepa Construction	Director	082 632 5589 ofentse obolepoc. co.za		
Ortia PMACHIELA	MWAD	Secretary	# wwao.org@yahoo.com = 0760756537	Du	
FRANCINA NKOSI	Waterberg Wome Advocacy Org	Chairlady	\$ 072 877 9972 www.org@yahoo.com	8	
AZZ MALÉMENA	HLAICAKO TRADIL	DIREGOR	8 083 770 5504 081 530 1190 1 19molemes Regueiton 8 0828726242	HURSO	
SEBARA ENTEN	SECUTIVOLUMIA	1 Owner	BOS28726242	7G	

Representative Name and Surname	Name of Organisation	Designation	Contact Details	Sign	Apologies
JUNES ERNOL	w Owner	ROCIANO	8		-
LEMARD, SOLE Leoni Kruger	BRILLENI TRADING	MANAGING DREFOR	3 082 578 81441 1 085-26-7 22 77 □ britentrading@webmall.co.z.		
Leoni Kruger	Magal Post	Editor	= 0736204731 = sub@mogolpos. co.2	The state of the s	
J		magal Post	8		
			8		
			8 1		
			8		
			8		
			8 1		
			8		
			F8		
			€		

APPENDIX B

PRESENTATIONS



NEMAI CONSULTING	KONSEPNOTULE Omgewingsimpakbepaling: Openbare Vergadering – Lephalale	Navrae:	Donavan Henning ☎ 011 781 1730 ☐ 011 781 1731 ☑ donavanh@nemai.co.za		
Kliënt:	water & sanitation Department Dep	Projek Naam:	Mokolo en Krokodilrivier (Wes) Wateraanvullings Projek (Fase 2A) (MKWAP- 2A)		
Datum:	11 Oktober 2018	Tyd:	09:00 – 13:00		
Voorsitter:	D Henning	Plek:	Mogol Klub, Grootgeluk Konferensiesaal, Lephalale		

<u>LW:</u> Die notule is nie 'n verbatim weergawe van die besprekings nie maar eerder 'n opsomming van die belangrike besprekings tydens die vergadering.

Teenwoordig

Verwys na die teenwoordigheidslys aangeheg as Bylaag A.

NR.		BESKRYWII	NG	AKSIE	TEIKEN- DATUM
1.	Opening en Ve				
1.1	 D. Henning het almal verwelkom en die volgende is beklemtoon: Die Openbare vergadering sal in Afrikaans gehou word maar die aanbiedings sal in Engels op die skerm verskyn. Sprekers kan bydraes in Afrikaans of Engels doen; Die vergadering is deel van die Omgewingsimpak Bepaling (OIB) Proses vir die voorgestelde Mokolo en Krokodilrivier (Wes) Wateraanvullings Projek (Fase 2A) (MKWAP-2A); en Belangrike kwessies sal genotuleer word en ingevoer word as deel van die OIB Proses, in die Kommentaar en Terugvoeringsverslag. 				-
2.	Teenwoordigheid en Verskonings				
	Geen verskonings was opgemerk nie. D. Henning het die lede van die projekspan voorgestel, soos hieronder getabuleer.				
	DWS	Applikant	R. Gillmer		
2.1	тсто	Implementeringsagent	K. Mabitsela A. Nelwamondo A. Thebe T. Shale	-	-
	МСС	Tegniese span	J. Kroon		
	Nemai	OIB Praktisyn	D. Henning C. van der Hoven		
		Spesialiste	A Gouws (Landbou) A Phamphe (Ekologie) B Orban (Wild)		



NR.	BESKRYWING			AKSIE	TEIKEN- DATUM
			C Chidley (Sosio-ekonomies) M Howard (HBPdam)		
3.	Doelwitte van	en Reëls vir die Vergade	ering		
3.1	 D. Henning het aangedui dat die doelwitte van die Openbare vergadering die volgende insluit: Om 'n oorsig van die voorgestelde MKWAP-2A te voorsien; Om die status van die Omgewingsimpakbepaling (OIB) aan te bied; Om 'n oorsig van die Konsep OIB-verslag vir die voorgestelde MKWAP-2A Wateroordragskema te voorsien; Om 'n oorsig van die Konsep Omvangsbepalingsverslag vir die voorgestelde Leengroewe te voorsien; en Om 'n geleentheid vir projekverwante besprekings te bied. 				-
4	Projek Oorsig				
wetgewir	ng van die Repul		Omgewingsimpakbepalingsve A) voorkeur neem oor enige a nflik bestaan.		
4.1	<u>Konteks</u>				
4.1.1	Aanbieding is deur J. Kroon gedoen wat die volgende hoofpunte ingesluit het: Verstaan RSA se waterskaarste; Nasionale reënval en potensiële verdamping; Internasionalegedeelde watergebiede; Projek oorsig. Sektorale watergebruik; Rekonsiliasie strategie studies; Energie en water vir energie; Nasionale ontwikkelingsvereistes; Rol en funksie van bestaande NWHBI om MKWAP te ondersteun; Voorgestelde MKWAP (Nuwe NWHBI); Belangrike tegniese OIB-kwessies; en Institusionele reëlings na implementering				
5	Omgewingsimpakbepalingsverslag – Wateroordragskema				
5.1	Oorsig van die	konsep OIB verslag		-	-
5.1.1	Aanbieding is deur D Henning gedoen wat die volgende hoofpunte ingesluit het: OIB-Proses — Wateroordragskema-infrastruktuur; Inhoud van die OIB verslag; Omgewingsregsraamwerk; Projek Beskrywing; Alternatiewe; Profiel van die ontvangsomgewing; Spesialis studies; Impakbepaling en versagtingsmaatreëls; Openbare deelname; en Gevolgtrekkings en aanbevelings.				



NR.	BESKRYWING	AKSIE	TEIKEN- DATUM
5.2	Spesialis studies	-	-
5.2.1	 A. Phamphe het 'n opsomming van die Terrestriële Ekologiese Impakstudie aangebied; B. Orban het 'n opsomming van die Wild Impakstudie aangebied; en A. Gouws het 'n opsomming van die Landbou impakstudie en Sosio-ekonomiese Impakstudie aangebied. 		
6	Omvangsbepalingsverslag – Leengroewe		
6.1	Oorsig van die Omvangsbepalingverslag	-	-
6.1.1	D. Henning het die volgende aangebied:Inhoud van die Omvangsbepalingverslag; enProgram.	-	-
7.	Bespreking		
7.1	P. du Plessis het gesê dat die toestand van hul paaie baie belangrik is en hoe sal dit tydens die konstruksie- en bedryfsfase hanteer word. D. Henning het aangedui dat 'n basislynstudie op alle paaie gedoen moet word voordat die konstruksie kan begin, om die huidige status van die paaie te bepaal. Sommige paaie sal nie aanvaarbaar wees vir gebruik tydens konstruksie nie en moet dan opgegradeer word. Daar word beplan om slegs die konstruksie serwituut vir toegang te gebruik, maar openbare paaie sal op tye gebruik moet word om by sekere punte langs die pyplyn uit te kom. Die vereistes van die padowerhede sal benodig word. Spesifieke versagtingsmaatreëls wat handel oor die gebruik van paaie, word ook in die Omgewingsbestuursprogram (OBP) ingesluit, wat aangeheg word aan die Finale Omgewingsimpakbepaling (OIB) verslag. Die OBP is 'n lewendige dokument wat tydens die konstruksie en bedryfsfase van die projek geïmplementeer sal word.	-	-
7.2	B. Enslin het gevra of die huidige posisionering van die konstruksiekampe op die geaffekteerde plase geskuif kan word. D. Henning het gesê dat die kontrakteur 'n besluit moet neem ten opsigte van die finale ligging en posisie van die ontspanningsareas en konstruksiekampe. Finale reëlings moet bespreek en gereël word met die geaffekteerde grondeienaars. Die OIB het aanwysings van die konstruksiekampe verskaf. Geen voorsiening word gemaak vir die akkommodering van arbeiders by die kampe nie, slegs vir die sekuriteit personeel. B. Enslin het ook gevra waar die akkommodasie kampe vir die personeel sal wees. D. Henning het gesê dat in die geval van MCWAP Fase 1 akkommodasie gevind is in die omliggende dorpe of areas wat verhuur is van private grondeienaars wat akkommodasie aangebied het. TCTO	-	-
7.3	het vereistes vir die akkommodasie kampe en stoor gebiede. A. Macheko het gesê dat openbare deelname baie belangrik is en dat almal in Lephalale moet weet wat aangaan. Hy het ook bygevoeg dat baie stakings plaasvind weens swak konsultasie met die gemeenskap. As lid van die Omgewingsgeregtigheidsforum is sy besorgdheid oor die omgewingsdeel van hierdie projek. Hy het reeds die impak van Medupi en Matimba gesien, en hierdie nuwe projek sal in die toekoms meer	A. Macheko	TBC



NR.	BESKRYWING	AKSIE	TEIKEN- DATUM
	steenkool kragstasies en myne toelaat om na ons omgewing te kom. Hy het sy kommer uitgespreek vir toekomstige geslagte. Marapong ly tans aan water tekorte in die gebied, en tog het die myne 'n konstante voorraad water. Hy het versoek dat die gemeenskap meer betrokke moet wees by projekte wat tans in die gebiede plaasvind, en dat die plaaslike munisipaliteit betrokke moet wees by die projek se openbare deelname.		
	D. Henning het gesê dat die huidige databasis van Belanghebbende en Geaffekteerde Partye vir die OIB ook nieregeringsorganisasies (NRO) en omgewingsbelangegroepe insluit wat spesifieke omgewingsbekommernisse, soos klimaatsverandering en water, het. In terme van konsultasie, het die projekspan probeer om 'n vergadering in Marapong te skeduleer om betrokke te raak met die gemeenskap, maar daar was geen lokaal beskikbaar nie. Dit kan verder met u bespreek word na die vergadering om te bepaal watter opsies daar bestaan. 'n Kennisgewingbord is in Marapong geplaas en 'n afskrif van die Konsep OIB-verslag is ook by die openbare biblioteek in Marapong geplaas.		
	D. Henning het opgemerk dat hierdie projek gesien word as infrastruktuur wat dit moontlik maak vir ontwikkelings wat water kort, om in die Lephalale-omgewing plaas te vind. 'n vergadering was gehou met die Departement van Omgewingsake (DOS) waartydens die projek se moontlike kumulatiewe impak ten opsigte van die watergebruikers se impak op klimaatsverandering bespreek is. DOS het aangedui dat die emittor verplig is om die klimaatveranderingstudie te doen, aangesien dit die bron van die impak is. D. Henning bedank A. Macheko vir sy deelname en het ook versoek dat indien hy sy eie databasis vir die Marapong-gemeenskap het, dit asseblief met die projekspan gedeel word om dit in die algehele databasis vir die projek in te sluit.		
	A. Nelwamondo het bygevoeg dat ten opsigte van watergebruik, elke gebruiker soos myne en munisipaliteite, het verskillende toekennings vir watergebruik en lisensies. Indien meer water vir die munisipaliteit benodig word, moet hulle aansoek doen vir 'n toename in hul watertoewysing. MCWAP-2A sal uiteindelik die water beskikbaarheid vir Lephalale verdubbel.		
7.4	F. Nkosi het gesê dat Medupi en Exxaro meer water gebruik, maar die gemeenskap gebruik minder water. Sy het opgemerk dat daar elke dag in Lephalale 'n rioolblokkering is en sy het gevra waarom riool nie hergebruik kan word om water te bespaar nie. Sy het gesê dat die rioolwater hergebruik moet word, en dan sal daar water beskikbaar wees vir die munisipaliteit om te voorsien aan die plaaslike gemeenskappe. Die Grondwet sê dat ons die reg het vir water. Nie lank gelede was daar in Onverwacht 'n tekort aan water nie en moes alternatiewe planne gemaak word. Die projek verklaar dat deur die implementering van MKWAP-2A dit toegang tot water in Lephalale tot gemeenskappe sal verhoog, maar die mense in Marapong het tans geen water nie en Medupi werk nog. As die gemeenskappe 'n pyplyn van die Zeelandwaterbehandeling plant na Onverwacht en Marapong gehad het, sal daar toegang tot water wees en die gemeenskappe sal baat vind. Al die nuwe myne en kragstasies het toegang tot al die water.	-	-
	D. Henning het aangedui dat die kwessies wat geopper is oor watervoorsiening aan plaaslike gemeenskappe, is 'n verantwoordelikheid van die munisipaliteit. Hy het opgemerk dat die projekspan nie noodwendig die beste geplaas is om te reageer daaroor		



NR.	BESKRYWING	AKSIE	TEIKEN- DATUM
	nie. Hy het aangedui dat een van die watergebruikers wat deur MKWAP-2A geïdentifiseer is, die Lephalale Munisipaliteit is. Hy het opgemerk dat hergebruik oor die hele land oorweeg word.		
	J. Kroon het bygevoeg dat MKWAP-2A van voorneme is om water aan verskillende gebiede te voorsien. Hy het opgemerk dat die kwaliteit van water uit hierdie voorgestelde skema nie geskik is vir menslike verbruik nie. MKWAP-2A sal water van die Mokolo-stelsel vrystel, wat dan vir huishoudelike doeleindes gebruik kan word		
	R. Gillmer het ook verduidelik dat die munisipaliteit in die toekoms planne het met Exxaro en myne om die watervoorsiening in Lephalale te verbeter. Die gemeenskap moet met die munisipaliteit praat om terugvoering te kry oor die toekomstige planne met betrekking tot watervoorsiening aan die gemeenskappe.		
7.5	E. Greyling het die projekspan bedank vir die gedetailleerde aanbiedings. Sy het aangedui dat die probleem is dat almal al dieselfde beloftes en gesprekke al gehoor en gesien het. Sy het bygevoeg dat sy hoor wat gesê word, en hierdie projek sal 'n groot negatiewe sosioekonomiese impak op die Steenbokpan-gebied hê. Selfs die mense wat voorheen werk van die projekte gehad het, het nie daarby baat gevind nie en jy sal dit by die volgende vergadering in Steenbokpan ook sien. Eskom gebruik die FGD, maar ons moet verstaan dat hulle 'n alternatief en planne gehad het wat baie minder water kon gebruik. Die water wat aan die gemeenskap van die Mokolodam voorsien word, sal teen dieselfde tarief as die water van MCWAP wees, en daarom wag die gemeenskap vir hoër watertariewe. Die gemeenskap leef met die wete dat die DOS nie hier is om ons omgewing of ons sake te verdedig nie. Ons woon almal hier en ons het dit almal gesien. Hierdie projek is 'n baie goeie voorbereide "gruwel verhaal".	-	-
	D. Henning het al die kwessies erken, gebaseer op die negatiewe impakte wat die gemeenskap al ervaar het. Hy het opgemerk dat die impakte wat moontlik deur die voorgestelde projek veroorsaak kan word, deur die projekspan geïdentifiseer is en versagtingsmaatreëls is voorgestel om hierdie impakte sover moontlik aan te spreek. Hy het verder gesê dat daar 'n gevolg is indien die voorwaardes van 'n omgewingsmagtiging nie nagekom word nie. J. Kroon het genoem dat die regering die maatskaplike gebruikerskomponent van die watervoorsiening vir huishoudelike		
	doeleindes borg en dit sal verskil van die kommersiële gebruikers se tarief. B. Enslin het gesê dat die Johannesburg burgemeester met betrekking		
	tot kunsmatige water, verklaar het dat R380 miljard opsy gesit moet word om infrastruktuur in Johannesburg te verbeter, aangesien ongeveer 75% van die infrastruktuur oud en foutief is. Hy het gevra of dit vir MKWAP-2A in ag geneem is.		
7.6	R. Gillmer het gesê dat die water in Johannesburg afkomstig is van die Vaalrivierstelsel en dat hul waterverliese 30% weens ou infrastruktuur is. Hy het opgemerk dat die duim-suig reël is dat 60% van die water wat gebruik word, as grys water sal uitkom. Die vasstelling van die infrastruktuur sal nie die vloei van die werke beïnvloed nie. Hy het ook genoem dat die terugvloei water in Lephalale sal nie water na Lephalale kan voorsien nie.	-	-



NR.	BESKRYWING	AKSIE	TEIKEN- DATUM
	J. Kroon het gevra of daar enige voorstelle is met betrekking tot hoe die plantegroei wat tydens die konstruksiefase van MKWAP -2A verwyder word, die dorp kan bevoordeel. Hy het die voorbeeld van De Hoopdam genoem, waar sommige van die plantegroei uit ontbossing in die damkom aan SANBI voorsien is om te bewaar.		
7.7	D. Henning het gesê dat daar voorsiening gemaak is vir die soektog, redding en verskuiwing van bewaringswaardige flora en fauna voor konstruksie.	-	-
	A. Gouws het gesê dat sommige bome wat verwyder is, ook as brandhout deur die plaaslike gemeenskap gebruik kan word.		
	L. Sole het verklaar dat sy fokus op omgewing-aangeleenthede is. Hy het aangedui dat die bestuur van afval en sanitasie by konstruksiekampe moet van die hoogste prioriteit wees. Hy merk verder op dat vragmotorbestuurders wat swaar vragte inbring, wat nie kan terug ry nie en uiteindelik naby bly, kan nadelige gevolge hê soos MIV en vigs. Hy het ook genoem dat leengroewe na konstruksie gerehabiliteer moet word.		
7.8	A. Nelwamondo het aangedui dat in die geval van MKWAP Fase 1, waar hulle hoogstens 800 werkers op die terrein gehad het, 700 plaaslike arbeiders het in bestaande woongebiede gewoon. Die geskoolde en semi-geskoolde werkers het in bestaande stede gebly of in kampe wat deur boere versorg was. Die kampeerterreine is weekliks geïnspekteer en as daar probleme gevind was, moes dit onmiddellik herstel word. Die munisipaliteit het ook 'n lys van alle arbeidskampe vir MKWAP-fase 1 gevra en ook inspeksies onderneem en daar was nooit enige probleme nie. Die vervoer van swaar vragte sal beplan moet word om genoeg tyd te gee vir die terugreis. Die kontrakteur moet sorg dat verskaffers hulself by hul skedules hou. Daar is tans 23 geïdentifiseerde leengroewe en gedurende die konstruksie- en myn fase sal aktiwiteite bestuur word in die OBP, wat deur die Departement van Minerale Hulpbronne (DMH) goedgekeur sal word. Sodra die mynbou afgehandel is, sal 'n toesluit plan saamgestel word en aan DMH voorgelê word vir magtiging. Grondeienaars sal ook geraadpleeg word. Sodra die afsluitingsplan goedgekeur is, kan die rehabilitasie en herstelfase begin en sodra dit gedoen is, sal die terrein deur die owerhede en die grondeienaar besigtig word. Met betrekking tot die verkryging van arbeid vir die leengroewe, sal die maksimum werkgeleentheid slegs ongeveer 5 wees, wat sal vereis word vir die bedryf van die leengroewe en masjinerie.		-
	F. Nkosi het gesê dat Lephalale 'n instroming van baie mense ervaar het. Hy het aangedui dat daar geen vaardigheidsontwikkeling plaasvind as deel van die projekte in Lephalale nie. Hy het beklemtoon dat daar vaardigheidsoordrag moet wees.		
7.9	A. Nelwamondo het gesê dat tydens die implementering van MKWAP Fase 1 en Medupi, was baie geleenthede geskep vir plaaslike arbeiders. Daar was baie opleiding, byvoorbeeld, MKWAP Fase 1 het 400 plaaslike arbeiders opgelei en daar word geglo dat daardie vaardighede nog steeds in die omgewing beskikbaar is. Met indiensneming, kan alle werksoekers hul spesifieke vaardighede registreer by die arbeids lesenaar. Die probleem ontstaan wanneer geskoolde werkers van buite die plaaslike gebied ingevoer word, dit is die laaste uitweg slegs	-	-



NR.	BESKRYWING	AKSIE	TEIKEN- DATUM
	wanneer die vaardighede nie plaaslik verkry kan word nie. Dit is nie beslis dat semi-geskoolde of geskoolde arbeid van Gauteng afkomstig sal wees nie. Die prioriteit vir hierdie projek is verkryging van plaaslike arbeid.		
	T. Shale het bygevoeg dat dit in die spesifikasies vir die kontrakteurs instruksies sal verskaf met betrekking tot die verkryging van plaaslike arbeid.		
	A. Macheko het verduidelik dat die munisipaliteit 'n raadslid of munisipale komitee moes toegewys het om te help met die openbare deelname van die projek in Lephalale, en om die projek aan die gemeenskap voor te stel. Hy het opgemerk dat konsultasie met die gemeenskappe altyd 'n uitdaging is.		
7.10	D. Henning het opgemerk dat die proses van openbare deelname as 'n minimum moet voldoen aan die vereistes soos uiteengesit in die OIB-regulasies. In die geval van munisipaliteite, is verteenwoordigers van die verskillende munisipale eenhede in die databasis ingesluit en geraadpleeg tydens die OIB. Afskrifte van die Omvangsbepaling- en OIE-verslae is ook aan die munisipaliteite verskaf. Toegewyde owerheidsvergaderings is ook gehou met amptenare van nasionale, provinsiale en plaaslike regering. Die raadslede van Thabazimbi en Lephalale is ook geïdentifiseer uit die wyke wat deur die projek geraak word.	-	-
	A. Nelwamondo het bygevoeg dat die Lephalale ontwikkelingsforum opdaterings van die projek gegee word om ook plaaslike belanghebbendes in die gebied in kennis te stel.		
7.11	F. Nkosi het gesê dat die projek alles in sy vermoë moet doen om inheemse bome vir toekomstige geslagte te bewaar.	-	-
	D. Henning het aangedui dat versagtingsmaatreëls met betrekking tot die beveiliging van flora in die OBP voorsien word.		
7.12	L. Sole het gesê dat geleenthede vir plaaslike besighede geskep moet word om voordeel te trek uit die projek.	-	-
7.13	B. Enslin het die besonderhede van die grondeienaars versoek van die databasis wat geraak word deur die gekose roete, asook 'n afskrif van die kaarte van die finale voorkeurroete.	Nemai	TBC
8.	Afsluiting		
8.1	D. Henning het almal teenwoordig bedank vir hul deelname en insette.	-	-
	Die vergadering het om 12:30 verdaag.		

Bylae
Bylaag A – Teenwoordigheidslys
Bylaag B – Aanbiedings



BYLAAG A

TEENWOORDIGHEIDSLYS



NEMA	ATTENDANCE REGISTER – EIA Phase Public Meeting	Queries:	Donavan Henning 1 011 781 1730 1 011 781 1731 1 donavanh@nemal.co.za
Clients:	water & sanitation Description	Project Name:	Mokolo and Crocodile River (West) Water Augmentation Project (Phase 2A) (MCWAP-2A)
	Department of the control of the con	Project No.:	10580
Date:	11 October 2018	Time:	9:00 - 13:00
Chairperson:	D. Henning	Place:	Mogol Club, Grootgeluk Conference Room, Lephalale

Representative Name and Surname	Name of Organisation	Designation	Contact Details	Sign	Apologies
Fanie Vogel		Meeting Chairman	\$ 082 325 3519		
Ronald Gillmer	DWS	Chief Engineer: Options Analysis	13 012 336 6933 1 082 791 0833 □ GillmerR@dws.gov.za	1m	
Hannes Pretorius	DWS	Area Manager: Hartbeespoort	© 012 253 1093 © 082 806 3681 ⇒ PretoriH@dws.gov.za		
Petrus Venter	DWS	Deputy Regional Director: North West	3 012 253 1026 § 082 807 6098 ☑ VenterP@dws.gov.za		
Rens Botha	DWS Limpopo-North West Proto CMA	Chief Engineer: Water Resources Management	☎ 012 392 1308 € 082 808 9560 ☐ BothaR@dws.gov.za		
Azwianewi Nelwamondo	TCTA	Environmental Manager	☎ 012 683 1200 € 082 809 5101 ☑ ANelwamondo@tcta.co.za	And	
Kgopotso Mabitsela	ТСТА	Project Manager		200	
Thembani Mashiane	TCTA	Project Coordinator	☐ 012 683 1223 § 078 696 2564 © tmashiane@tcta.co.za		

Representative Name and Surname	Name of Organisation	Designation	Contact Details	Sign Apolo	ogies
Andries Thebe	ТСТА	Land Acquisition Manager	☎ 012 683 1200	AT-	
Segomotso Kelefetswe	ТСТА		☎ C12 683 1200		
Thato Shale	тста	Social Specialist	☎ 012 683 1229 • tshale@tcta.co.za	And the second	
Minenthle Luthuli	тста		☎ 012 683 1226 ∮ ⊠ mluthuli@tcta.co.za	10	
Jaap Kroon	TCTA/Aurecon	MCC	13	Agen	
Johan Pienaar	мсс	Project Manager	23 012 643 0670	11	
Christian Van Der Hoven	Nemai Consulting	EIA Assistant	☎ 011 781 1730 ChristianVdH@nemal.co.za	AND I	
Donavan Henning	Nemai Consulting	EIA Project Leader	25 011 781 1730 ∮ 082 891 0604 ⊆ donavanh@nemal.co.zer)		
Ban Oran	Visito	£16006181	83400-031	00	
Danier		Enkeldracci	t E	Daye	
Della chellen	EXXHRO	Progect Warran	1 071 603 8844	· can Add .	4
A howeo		0		-8	

Representative Name and Surname	Name of Organisation	Designation	Contact Details	Sign	Apologie
Stampie NG	ExxAlo	Mari Gra	2 614763 9091 € 083 657 3080 B Stumbs, Net & Ex	Ans.com	
MARO SIGN	AFUCA	CAMPAGNER	B Stupit. NEL & EX		
Yourdiza Xhome		Program Officer	E nong@esthip.org 29		
Ashefore	Nemai	Edgin	Anhafare Peromaira	Maria	
= Greyling	Private		BOSZ8638696 Belanogt@gnail.com	Miller.	
DRIDIEIES MOCHE	· WEJE	Chairperon	0789245413 wej-fosum@gmailco	Medin	
Ofentse Motshame	Balepa Construction	Director	082 632 5589 ofentse obolepoc. co.za		
ortia Practitus	WHO	Sporretory	# wwao.org@yahoo.com = 0760756537	Du	
FRANCINA NKOSI	Waterberg Wome Advocacy Org	Chairlady	\$ 072 877 9972 www.org@yahoo.com	8	
AZZ MALÉMENA	HLAICAKO TRADIL	DIREGOR	8 083 770 5504 081 530 1190 1 19molemes Regueiton 8 0828726242	HURSO	
SEBARA ENTER	SECUTIVOEWAID	1 Owner	BOS28726242	7G	

Representative Name and Surname	Name of Organisation	Designation	Contact Details	Sign	Apologies
JUNES ERNOL	w Owner	ROCIEDA	8		-
LEMARD, SOLE Leoni Kruger	BRILLENI TRADING	MANAGING DREFOR	3 082 578 81411 1 085-26-7 22 77 □ britentrading@webmall.co.z		
Leoni Kruger	Magal Post	Editor	= 0736204731 = sub@mogolpos.co.2	The state of the s	
J		magal Past	8		
			8		
			8		
			8 (
			8		
			8 1		
			8		
			F8		
			€ ∞		

BYLAAG B

AANBIEDINGS



NEMAI CONSULTING	DRAFT MINUTES EIA Phase Public Meeting - Steenbokpan	Queries:	Donavan Henning ■ 011 781 1730 ■ 011 781 1731 ⊠ donavanh@nemai.co.za
Clients:	water & sanitation Department: Water and Sanatation REPUBLIC OF SOUTH AFRICA A new word for water	Project Name:	Project (Phase 2A) (MCWAP-2A)
Date:	11 October 2018	Project No.: Time:	10580 14:30 – 17:00
Chairperson:	A. Nelwamondo	Place:	Lesedi Thusong Community Centre, Steenbokpan

<u>LW:</u> These minutes are not intended as a verbatim transcript of the meeting, but rather as a summary of the salient discussions which took place.

Attendance

Refer to the completed Attendance Register contained in Appendix A.

NO.		DESCRIPTION	ON	ACTION	TARGET DATE
1.	Opening and V				
1.1	A. Nelwamond following: The public presentation of preference of the public Assessment River (Wessea); and Matters rais Responses	-	-		
2.	Attendance an	d Apologies			
	The following members of the project team were present at the meeting:				
	Organisation	Role	Representatives		
	DWS	Applicant	R. Gillmer		
2.1	TCTA Implementing Agent K. Mabitsela A. Nelwamondo T. Shale M. Luthuli				-
	MCC	Technical Team	J. Kroon		
	Nemai Consulting	Environmental Assessment Practitioner	D. Henning C. van der Hoven		
NO.	DESCRIPTION			ACTION	TARGET DATE
3.	Purpose of the Meeting				



NO.	DESCRIPTION	ACTION	TARGET DATE
3.1	 A. Nelwamondo indicated that the purpose of the meeting included the following To provide an overview of the proposed MCWAP-2A; To present the status of the EIA; To provide an overview of the draft EIA Report for the proposed MCWAP-2A: Water Transfer Infrastructure; To provide an overview of the draft Scoping Report for the proposed MCWAP-2A: Borrow Pits; and To provide a platform for project-related discussions. 	-	-
4	Project Overview		
Africa (R	stated that the content of the draft EIA Report and appendices and preva SA) legislation takes preference over any of the presentations or answe should any conflict arise.		
4.1	Context		
4.1.1	 J. Kroon presented the following: Understanding RSA's water scarcity; National rainfall and potential evaporation; Internationally shared basins; Sectoral water usage; Reconciliation strategy studies; Energy and water for energy; National development imperatives; Role and function of existing NWRI to support MCWAP; Proposed MCWAP (New NWRI); Key technical EIA issues; and Institutional arrangements following implementation 	-	-
5	EIA – Water Transfer Infrastructure		
5.1	Overview of the Draft EIA Report	-	-
5.1.1	 D. Henning presented the following: MCWAP-2A components – Water Transfer Scheme Infrastructure; Outline of the EIA process; Content of the EIA Report; Environmental Legal Framework; Project Description; Alternatives; Profile of the receiving environment; Specialist studies; Impact assessment and mitigation measures; Public participation; and Conclusions and recommendations. 		
6	EIA – Borrow Pits		
6.1	Overview of the Draft Scoping Report	-	-
6.1.1	D. Henning presented the following:Content of the scoping report; andProgramme.		
7.	Discussion		



NO.	DESCRIPTION	ACTION	TARGET DATE
7.1	A question was asked about what the current allocation of water is for Medupi and for the town of Lephalale that will be supplied from MCWAP-2A.	-	-
	A. Nelwamondo stated that currently MCWAP-2A will provide Lephalale with 7 million m³/annum, whereas the allocation for Medupi will be approximately 23 million m³/annum.		
7.2	The concern was raised that in the presentation, climate change and the drought that the Eastern Cape and Cape Town have been experiencing was mentioned, therefore South Africa must prioritise water. South Africa signed the Paris Agreement in order to ensure that the country will reduce its air emissions, especially coal-fired plants. We need to ask ourselves is this water for industry or for the country, and does this project support polluters by providing industries with water and ultimately neglecting food production by taking the farmers' water?	-	-
	A. Nelwamondo explained that Medupi will be one of the first power stations that will implement the Flu-Gas Desulphurisation process, which was granted Environmental Authorisation on 6 September 2018, and the FGD technology is designed in order for Medupi to lower emissions.		
	An attendee raised the concern that with regards to the promises of local employment that was presented earlier, they should not just be empty promises, but actually needs to happen.		
	A. Nelwamondo stated that they will require approximately 500 local labourers, which will have to be split between Thabazimbi and Lephalale due to the project area falling within both municipalities. Skills will also be transferred to the local community during the construction phase, in order to provide skills that can be used even when the project is complete.		
7.3	Another attendee raised a concern with regards to jobs, stating that according to the maps in the presentation, majority of the project occurs within the Lephalale local municipality, and therefore the majority of the local jobs should be given to the communities of Lephalale, it will be impossible for someone to travel from Lephalale all the way to work in Thabazimbi, and vice versa. It was added that with regards to the transfer of skills from the project, it has to be done properly so that the local people can benefit, and instead of only providing skills during construction, they must start transferring skills before the recruitment of local labour starts for the project.	-	-
	A. Nelwamondo stated that the training and skill transfer will be planned and provided by the contractor, and TCTA will manage the contractor to ensure that skills are transferred to the local community. Skills can't be transferred now as the contractor still needs to be appointed, which will be during procurement which is only after environmental authorisation is granted and the final design phase is complete. It was asked whether the project team will come back on 29 October		
	2018.		
7.4	D. Henning stated that the 29 October 2018 is the last day of the public review period of the Draft EIA Report (Water Transfer Infrastructure) and Draft Scoping Report (Borrow Pits) and will be the last day to provide comments. Hardcopies of the draft reports are available in the front of the Thusong Centre at reception to provide comments. If Environmental Authorisation is issued, and after the EIA process, other processes will	-	-



NO.	DESCRIPTION	ACTION	TARGET DATE
	start like the implementation of the project, there will be labour desks to assist with local employment and a community liaison officer (CLO).		
	An attendee added that the municipality must be present at these meetings in order to ensure that commitments made with regards to local employment are kept.		
	D. Henning stated as part of the EIA process, there has to be engagement with the local municipalities that have jurisdiction in the project area. Therefore for this project, the Thabazimbi and Lephalale local municipalities were engaged with from the start of the project. With regards to the employment process of local labour, there is a protocol and municipal processes that must be followed by the contractor and in the implementation phase.		
	J. Motlogelo stated that he was concerned about the pipeline route traversing the farms, because they stay on farms and have graves of their families on the farm. Previous projects affected their graves and the area was cleared and graded without their consent. Were heritage resources taken into account by the project?		
7.5	D. Henning stated that as part of the EIA phase, specialist studies were conducted along the pipeline route in order to assess any sensitive environmental features that could possibly be impacted by the project infrastructure. There was a heritage impact assessment, where the specialist reviewed all possible heritage resources on-site (graves, structures etc.). All graves are protected, and if any heritage resources have to be moved, there is a specific process prescribed by legislation that will have to be followed. Mitigation measures are also provided in the specialists report in order to mitigate the impact on heritage resources that could occur on site, and if relocation is necessary, then a process is provided in order to relocate the graves. Before construction commences, a walk-down survey will commence within the planned construction servitude, in order to identify and demarcate all heritage resources, existing structures and sensitive environmental features (fauna/flora/wetlands/pans) that will have to be protected during the construction period.	-	-
7.6	An attendee stated that their ward councillor is N. Pienaar, and when we start with the implementation of MWAP-2A, the ward committee should be the first point of contact in order to ensure construction goes ahead smoothly with no issues. D. Henning stated when we identified councillors and ward committee members, engagement is made with the office of the speaker of the local	-	-
7.7	municipalities. An attendee had the concern that the local community is still informal, there is no development in this area, and the many projects just come and go without improving the lives of the community. There are no secondary schools or crèches in the community. It was recommended that the CSI of the MCWAP-2A should be different from the past projects and needs to be in the community.	-	-
7.8	P. Mogwai asked about the CLÓ. A. Nelwamondo explained that the CLO will be part of the construction phase, and will be local who will work closely with ward committee members during construction to assist with engagement with the local communities with addressing concerns and issues.	-	-
7.9	J. Motsheqoa stated that approximately 2 km from the Thusong Centre, there is an old facility which was used as a school but is no longer in	-	-



NO.	DESCRIPTION	ACTION	TARGET DATE
	use. There is a possibility of using that facility in Steenbokpan as a training centre for the local labourers of Steenbokpan during the construction period.		
	J. Moatshe asked that more information on the project needs to be accessible to the community.		
7.10	A. Nelwamondo stated that a copy of the Draft EIA and Draft Scoping Report has been made available to the community and is situated at the reception area of the Lesedi Thusong Centre.	-	-
	The concern was raised that landowners affected by the pipeline are not present at the meeting in Steenbokpan, and whether another meeting will be held with them.		
7.11	D. Henning stated that a number of meetings were held with the landowners, and landowners were present at the public meetings held in Thabazimbi and in Lephalale. As part of the EIA process, it is an obligation to have engagement and meetings with the directly and adjacently affected landowners, which has been done.	-	-
8.	Closure		
8.1	A. Nelwamondo thanked everyone for their positive participation and valuable input. The meeting adjourned at 17:00.	-	-

Appendices
Appendix A – Attendance Register
Appendix B – Presentation



APPENDIX A

ATTENDANCE REGISTER



NEMAI CONSULTING	ATTENDANCE REGISTER EIA Phase Public Meeting	Queries:	Donavan Henning ■ 011 781 1730 □ 011 781 1731 □ donavanh@nemai.co.za	
Clients:	water & sanitation	Project Name:	Mokolo and Crocodile River (West) Water Augmentation Project (Phase 2A) (MCWAP-2A)	
	West and Sentation A new word for water	Project No.:	10580	
Date:	11 October 2018	Time:	14:30 - 17:00	
Chairperson:	D. Henning	Place:	Lesedi Thusong Community Centre, Steenbokpan	

Representative Name and Surname	Name of Organisation	Designation	Contact Details	Sign	Apologies
Fanie Voget		Meeting Chairman	1 082 325 3519 ■ Fanie.vogel@gmail.com		
Ronald Gillmer	DWS	Chief Engineer: Options Analysis	2 012 336 6933 1 082 791 0833 2 GillmerR@dws.gov.za	13	
Hannes Pretorius	DWS	Area Manager: Hartbeespoort	© 012 253 1093 € 082 806 3681 ■ PretoriH@dws.gov.za		
Petrus Venter	DWS	Deputy Regional Director: North West			
Rens Botha	DWS Limpopo-North West Proto CMA	Chief Engineer: Water Resources Management	© 012 392 1308 ★ 082 808 9560 ■ BothaR@dws.gov.za		
Azwianewi Nelwamondo	TCTA	Environmental Manager	23 012 683 1200	Alas	
Kgopotso Mabitsela	TCTA	Project Manager	2 012 683 1200	AND	
Thembani Mashiane	TCTA	Project Coordinator			

Representative Name and Surname	Name of Organisation	Designation	Contact Details	Sign	Apologies
Andries Thebe	т ста	Land Acquisition Manager			
Segomotso Kelefetswe	тста				
Thato Shale	TCTA	Social Specialist	2 012 683 1229	+	
Minenthle Luthuli	тста		2 012 683 1226 t ⊠mluthuli@tcta.co.za	All the same of th	
Јаар Кгооп	TCTA/Aurecon	MCC	1 083 627 5911 ■ jaap@kroon.co.za	Kho-	11 11 11 11
Johan Pienaar	мсс	Project Manager	☎ 012 643 0670	11	
Christian Van Der Hoven	Nemai Consulting	EIA Assistant	23 011 781 1730	That	
Daniel Ramosa	Nemai Consulting	EIA Public Participation	☎ 011 781 1730 € ≅		
Donavan Henning	Nemai Consulting	EIA Project Leader	13 011 781 1730 1 082 891 0604 ■ donavanh@nemai.co.za	M	
			23 1 1	1	
			75 1. 189		

Representative Name and Surname	Name of Organisation	Designation	Contact Details	Sign	Apologies
Motshegoa Jonas	LESEDÍ		a 1 ∞ 0 → 2 869 1992		
Jacob Moraka	Lesedi		0606516921	Jon	2
Lea Mokwers	tr (t		0196612121	Wan-	
Mokhegoa Hendrich	Lesedi		8 0128334180	Aldyngoo	
Tolen motioge.	hesed ug		B 0765080263	Bri. On	
Tuki Molesina	Lesedi		079279784/	Actoles in	
JOSEPH N/KWOLI	resedi.		0638315994	2	
Husnang Barree	Lesad.		8 OEI 818 2367	Aure.	
Christina Rundro	Lefedi		B 071149 2880	Orac	
Situro Majopholo	Forum STEEL DOCK AN		076 572 6963	Hig	
Jaco / boto HE	Community		6 673 0925 138	1	

Representative Name and Surname	Name of Organisation	Designation	Contact Details	Sign	Apologies
Matta TS	Ward Com	member	: 082 3069482	Harry	
Mesica J.M.			0712001672	Desui	
Masalame			0716325779	MET?	
LESEMYA M.P			1	P. 10-31	
MOSIPIDIOS	WARD	MEMBER	0833 609234	THE STATE OF THE S	
CBAGENG KJ	Ward	Member	0663388812	a.	
MNAMY S.J	nard	Member	0767565530	47	
Petrus Magwai	words	Membr	1 0729719516	ns	
Data molekats			1019 622 0263	\$2.10	
DRUZD MAJA	17	7	0728187507	A	
Rasina Lesay	j)	Ar	08/03929/5	Alexant.	

Representative Name and Surname	Name of Organisation	Designation	Contact Details	Sign	Apologies
Releccan	Lesedi"		0711746147	Delagage	
Reborg Levele	Lesedi		3 t	PP	
Drid Magwai	Lebedi		0608029370	and the same of th	
LACCY Molwarter	v LESED!		0639617706	Fig.	
Jeange Mashabure	Lesed:		0607786899		
David Lebudi	Lesed.	allessa and an	B 0603110487	RADIST	
EDWARD LEBUR	LESEDING		\$ 063 280 0915	, Aleb	
TSh dopelo Serioman	Lesedi		© 0736492615	T. Seiteboan	
Simon Morany	y Lesel		0)34296364	Duningas	
Letter & ckolor	x (Lesect:		=0731494886	De de	
Saar Mokheger	Leserti		±0766534203	theng.	

Representative Name and Surname	Name of Organisation	Designation	Contact Details	Sign	Apologies
SELLO MAGNAN	PHONOLONG		1 0797273698	Molum	
Rosiner mobile	(esedi		8 6 0764575165	KE	
Isholofelo Lesenga	Kese di		066 255 4738	ET LERNIA	
Paulus Tsipole	Lesed:		a t 0723662012	Poul	
Kleinkoollas	hosodi		t =	totalai	
Anna Moatshe	Lesedi		s 672 666 9160	Am moatshe	
STEPS ILAKPED	Lesedi.		© 081 85 48 976	Xeley	
Inkie Magoci	desed!	163	082 951 7947		
Annomarie maus	Lesedi		© 0728166615	for the second	
Elizabet hMappe	Lesed:		0762550960	KE Maroperg	
Lebogang Mondiare	hesedi		0784395530	L.m. mondiane.	

Representative Name and Surname	Name of Organisation	Designation	Contact Details	Sign	Apologies
Dear muntai	heseding		± ± ∞01823\$749	+00	, ,
Stymotherno	Leseoli		± 073107327	8	
DS MEINONTH	LESEDI		0786250927	A4	
Tm. MAROPEW	Lesedi		\$07387/82 62	Tom	
J.D. Molere			± 060 884 9290	Molege	-
TW MONTSHE	LESE di		B 0769297402	DL	
IM MAROPEN	Lesedi		80738718262	Tom	
LM Madaloca	(080)		0165078312	Maxielaco.	
DR Magae	Lesed?		:0818980707	We	
I. Fangara	LeSedi		0734489456	The tree of the second	
A Molesina	=		0710342848	ATTO	

Representative Name and Surname	Name of Organisation	Designation	Contact Details	Sign	Apologies
THING MOCKETTS		-	0794691514	(2)	
aniel Malier			0765062335	Moie	
DINOCETE MOLLINGTIMA			0786250 927	ALL .	
Janes Morney			3 01/33 99448	ALC:	
Janes Moley			± 060 884 9290	Moberto	
William Morryte			© 0769297402	Onl	
glaria mountion			= 0183572835	mmi	
			8		
			R 2		
			8		
			€		

Representative Name and Surname	Name of Organisation	Designation	Contact Details	Sign	Apologie
			8		
SOLOMON PITSE				A.S. PITSE	
Was finks			8	Birks	
Sarah Molley			B 0634558225	To Call Spre	
Sarab Mollsu PETRUS Obstrant			670404562208	n He	
0.0027.47.			B		
			8		
			8		
			l s		
			8		
			8		
			8		
	_				
			3		
			8	8	
			8		
			1		

APPENDIX B

PRESENTATIONS

